Henderson County Code Enforcement Services

240 2nd Avenue East Hendersonville, North Carolina 28792 Phone (828) 697-4857 Fax (828) 697-4535

MEMORANDUM

DATE: April 22, 2009

TO: Technical Review Committee

TRC MEETING DATE: May 5, 2009

REGARDING: Major Site Plan Review

NAME OF APPLICANT: Valley Hill FD

DEPARTMENT: Code Enforcement Services

STAFF CONTACT: Toby Linville **ATTACHMENTS:** Site Plan

Please find attached plans for the following development proposal to be reviewed by the Henderson County Technical Review Committee on May 5, 2009.

Major Site Plan Review

Stuart Stepp AIA, agent on behalf of the owner, Michael Ruddy and Valley Hill Fire Department, applicant submitted the major site plan for this project. They wish to utilize the property for a Fire and Rescue Station which requires major site plan review per S.R. 5.9

SR 5.9. Fire and Rescue Station

- (1) Site Plan. Major Site Plan required in accordance with §200A-299 (Major Site Plan Review).
- (2) Lighting. *Adequate lighting* shall be placed in areas used for vehicular/pedestrian access including, but not limited to: stairs, sidewalks, crosswalks, intersections, or changes in grade. *Lighting mitigation* required.
- (3) Accessibility. *Roads* shall be maintained for motor/emergency *vehicle* access.
- (4) Operations. No drills are to be held before 8:00 a.m. or after 10:00 p.m. on an existing *residential zoning district*. No fire trucks or other emergency *vehicles* are to be permanently stored outdoors.

The project site is located on approximately 2.73 acres of land (PIN: 9559607466) located along Brevard Rd. just east of the intersection with White Pine Dr. The project is located in Upper French Broad WS-IV PA water supply watershed but not in a floodplain (see Plan). The project is located in the Residential 2 (R-2) zoning district. Public water (City of Hendersonville) and private septic are proposed.

If you would like to submit your changes early please use the comment sheet provided and sending it back via email to tlinville@hendersoncountync.org.

HENDERSON COUNTY REVIEW AGENCY RESPONSE FORM

I have reviewed the major site plan and offer the following comments:		
(If necessary use back of form of	r additional sheets for comments)	
Reviewed By	Agency	Date
Please Return to:	Toby Linville	org

828-694-6627

Henderson County, NC - Zoning Information Report

Date: April 21, 2009 PIN: 9559607466
Owner Name: RUDDY, MICHAEL T
Mailing Address: 1910 BREVARD RD
Situs Address: No Address Found

Parcel Number: 1001663



History: No History Found
Permit: No Permit Found
Date: No Date Found
NEW Zoning Districts: Residential 2
Acreage: 2.7300
Municipality Boundaries: No City Found
No Ordinance Found

PA

WS IV

Upper French Broad River (Asheville)

OLD 1982 Flood Zones 03-01-1982: No Flood Zone Found No Flood Zone Found NEW 2008 Flood Zones 10-02-2008: No Flood Hazard NEW 2008 Floodway 10-02-2008: No Floodway

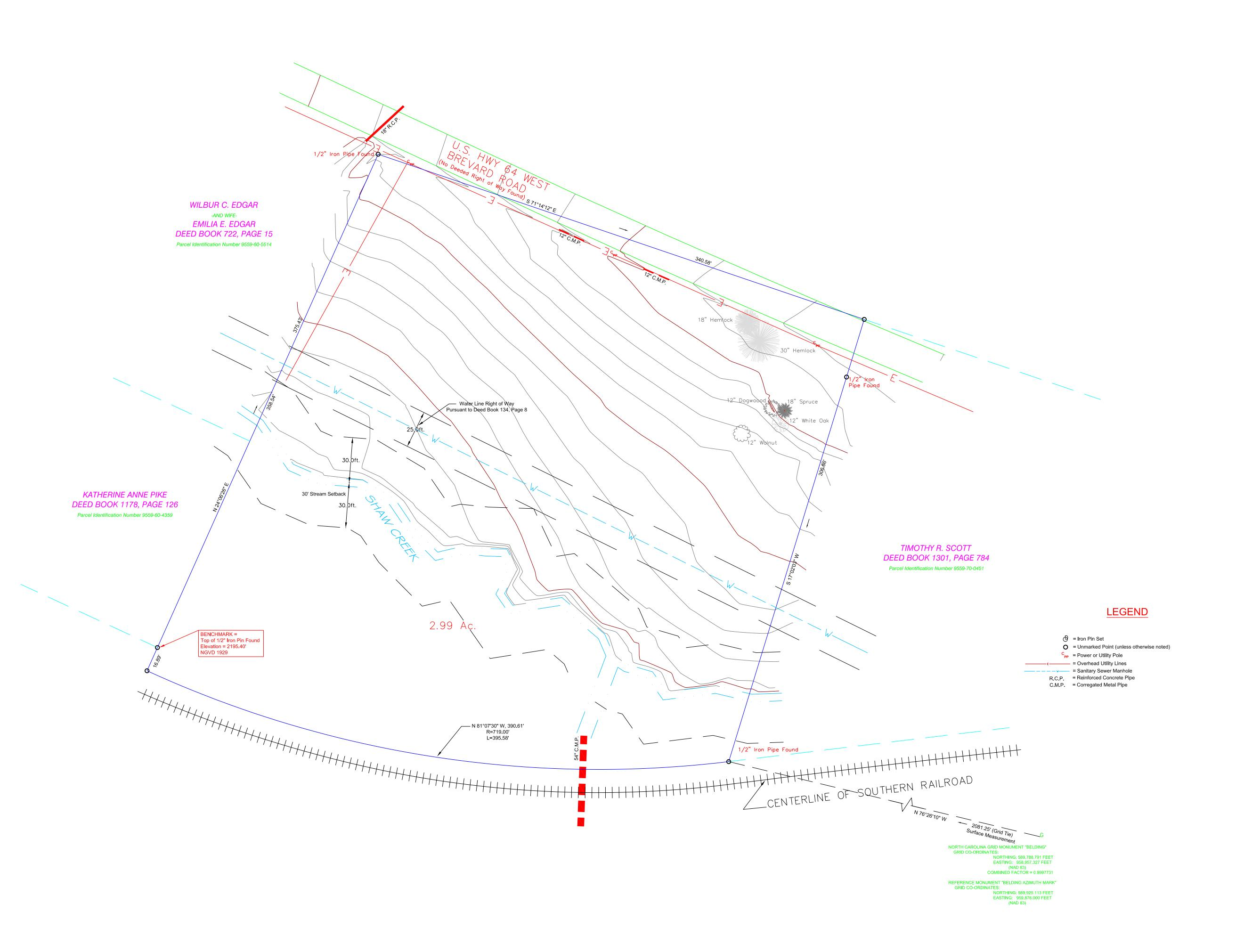
NEW 2008 Flood Panel 10-02-2008: 9559
Protected Ridges: No

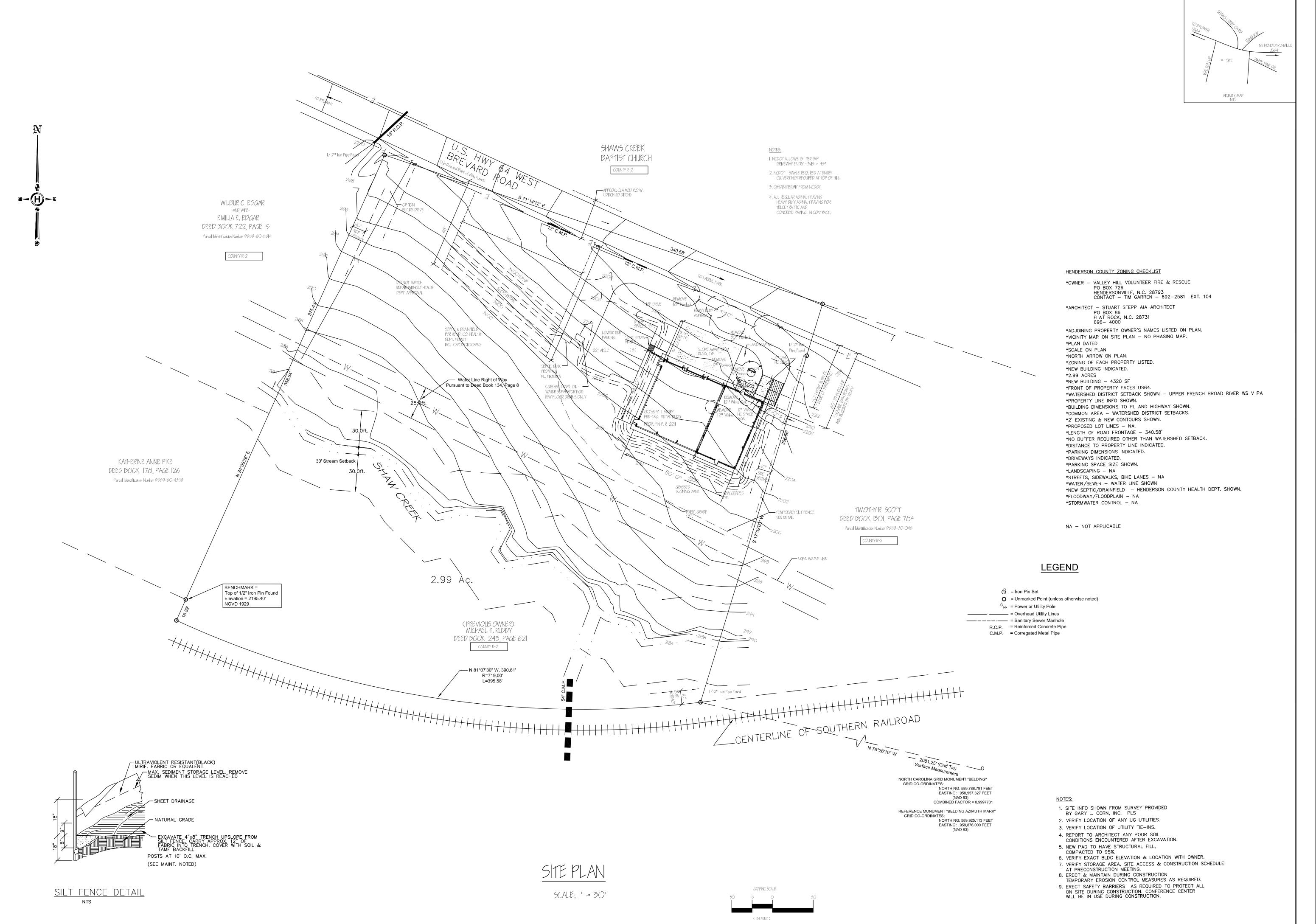
City of Hendersonville Annexation

Resolution: Fire Tax Districts:

Water Supply Watersheds:

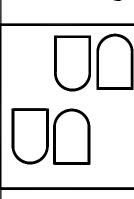
02 Valley Hill Fire 02 Valley Hill Fire





REVISIONS

STUART STEPP, AIA ARCHITECT 2686B SINGLETON CENTRE HISTORIC FLAT ROCK NC 2875 828-696-4000



HILL VOLUNTEER FIRE & RESCUE #4 US 64 WEST ON COUNTY, N.C.

JOB NO.

0911

DATE

4-21-09

DWG NO.

SP-1