213 1st Avenue East • Hendersonville, North Carolina 28792 Phone (828) 697-4819 Fax (828) 697-4533

MEMORANDUM

TO: Review Agencies (see distribution list)

TRC MEETING DATE: July 1, 2008

SUBDIVISION: Laurel Rock Reserve Revised Master Plan and Phase I Development

Plan (2008-M11)

NAME OF APPLICANT: Andy Anderson (Lark Properties, Inc.), Owner

DEPARTMENT: Planning

STAFF CONTACT: Matt Cable, Planner

ATTACHMENTS: Request for Committee Action with Attachments

Please find attached plans for the following development proposal to be reviewed by the Henderson County Technical Review Committee on July 1, 2008.

Revised Master Plan and Phase I Development Plan for Laurel Rock Reserve Major Subdivision (2008-M11)

Mr. Eric McAbee, PLS with McAbee and Associates Professional Land Surveyors, agent, on behalf of Andy Anderson of Lark Properties Inc. (formerly Couch Mountain Properties, LLC), owner, submitted the Revised Master Plan and Phase I Development Plan for this project. Laurel Rock Reserve is a development proposed to contain 137 single family lots (previously proposed to contain 149 single family lots). Phase I of Laurel Rock Reserve is proposed to contain 50 of the 137 single family lots.

The project site is located on approximately 309.85 acres of land located near the intersection of Hutch Mountain Road (SR 1556) and Clark Gap Drive. The project site is composed of three (3) separate parcels: (1) Parcel **9662-80-3323** with approximately 10.28 acres; (2) Parcel **9661-99-7788** with approximately 134.88 acres; and (3) Parcel **9672-01-2875** with approximately 164.69 acres. Phase I is proposed to include 112.63 of the 309.85 acres.

The project is not located in a water supply watershed district nor is it located within the floodplain (see Master Plan). According to County records, the project site does contain a protected mountain ridge. The project is located in two (2) different districts. Parcel 9662-80-3323 is located in the Residential Two (R2) zoning district. Parcels 9661-99-7788 and 9672-01-2875 are located in the Residential Three (R3) zoning district. Private individual wells and private individual septic are proposed.

Please review the attached plans and return any comments to the Henderson County Planning Department by June 27, 2008 either by printing out the comment sheet provided or sending it back to the Planning Department via email to mcable@hendersoncountync.org. The Henderson County Technical Review Committee will consider your comments when reviewing the proposed plans.

Distribution List

Henderson County Technical Review Committee
Terry Layne, Henderson County EMS Director
Curtis Griffin, Henderson County Property Addressing Coordinator
Dr. Stephen Page, Superintendent, Henderson County Public Schools
Commander Eddie Watkins, Henderson County Sheriff's Dept.
Chief Greg Garland, Fletcher Fire & Rescue Department, Inc.
Josh Lanning, Assistant District Engineer, NCDOT

HENDERSON COUNTY PLANNING DEPARTMENT REVIEW AGENCY RESPONSE FORM

I have reviewed the I) and offer the follo	e plan(s) for subdivision application #2008-M11 (owing comments:	Laurel Rock Reserve Phase
(If necessary use back of	of form or additional sheets for comments)	
Reviewed By	Agency	Date
Please Return to:	Matthew Cable, Planner Henderson County Planning Department 213 1 st Avenue East Hendersonville, NC 28792 mcable@hendersoncountync.org	

File No. 2008-M11

REQUEST FOR COMMITTEE ACTION

HENDERSON COUNTY TECHNICAL REVIEW COMMITTEE

MEETING DATE: Tuesday, July 1, 2008

SUBJECT: Revised Master and Phase I Development Plan for Laurel Rock Reserve Major

Subdivision (2008-M11)

STAFF CONTACT: Matthew Cable

ATTACHMENTS: 1. Staff Report

2. Vicinity Map

3. Subdivision Application

4. Emergency Service Impact Report

5. Traffic Impact Analysis Executive Summary and Conclusion

6. NCDOT Driveway Permit

7. Deeded Right-of-Way

8. Revised Master Plan

9. Phase I Development Plan

SUMMARY OF REQUEST:

Mr. Eric McAbee, PLS with McAbee and Associates Professional Land Surveyors, agent, on behalf of Andy Anderson of Lark Properties Inc. (formerly Couch Mountain Properties, LLC), owner, submitted a Revised Master Plan and Phase I Development Plan for the project known as Laurel Rock Reserve. The original Master Plan was approved by the Planning Board on December 20, 2007 with conditions.

The project is located on approximately 309.85 acres of land located near the intersection of Hutch Mountain Road (SR 1556) and Clark Gap Drive. The project site is composed of three (3) separate parcels:

- (1) Parcel 9662-80-3323 with approximately 10.28 acres;
- (2) Parcel 9661-99-7788 with approximately 134.88 acres; and
- (3) Parcel 9672-01-2875 with approximately 164.69 acres.

The Revised Master Plan proposes a total of 137 single family lots which is a reduction from the previously approved 149 single family lots. The applicant is currently proposing a density of 0.44 dwelling units per acre (an average of 2.26 acres per dwelling unit). Phase I of Laurel Rock Reserve is proposed to contain 50 of the 137 single family lots on 112.63 acres.

The project is not located in a water supply watershed district nor is it located within the floodplain. According to County records, the project site does contain a protected mountain ridge and slopes in excess of 60 percent. The project is located in two (2) different zoning districts. Parcel 9662-80-3323 is located in the Residential Two (R2) zoning district. Parcels 9661-99-7788 and 9672-01-2875 are located in the Residential Three (R3) zoning district. Private individual wells and private individual septic are proposed to serve the project site.

TECHINCAL REVIEW COMMITTEE ACTION REQUESTED:

Staff has found that the Revised Master Plan and Phase I Development Plan appear to meet the technical standards of the subdivision regulations of Chapter 200A, Henderson County Land Development Code (LDC) except for the comments listed in the Staff Report (See Attachment 1). Staff recommends approval of the Revised Master Plan and Phase I Development Plan subject to the developer addressing any issues raised by the Technical Review Committee and addressing the comments listed in the Staff Report.

Suggested Motion:

I move that the Technical Review Committee find and conclude that the Revised Master Plan and Phase I Development Plan appear to comply with the subdivision provisions of Chapter 200A, Henderson County Land Development Code (LDC);

And

I further move that the Revised Master Plan and Phase I Development Plan be approved subject to the following conditions: the applicant satisfies any conditions that may result from the comments listed in the Staff Report (Attachment 1) or other comments from discussion at the Technical Review Committee meeting.

Henderson County Planning Department Staff Report

Revised Master Plan & Phase I Development Plan for Laurel Rock Reserve (2008-M11)

Mr. Andy Anderson with Lark Properties Inc., Owner Mr. Eric McAbee, PLS with McAbee & Associates Professional Land Surveyors, Agent

Master Plan Comments:

According to Chapter 200A, Henderson County Land Development Code (LDC) §200A-309, the purpose of a Master Plan is to provide general information about the proposed development to allow for an assessment of its impact on the orderly growth and development of the County, environmental quality, land values, natural features identified on the site analysis sketch and the County's roads and governmental services. During the review of the Master Plan, the Technical Review Committee should take into consideration: applicable recommendations of the *Henderson County 2020 Comprehensive Plan*, the potential use of the land to be subdivided, and the impact of the subdivision and proposed use whether residential, commercial or industrial.

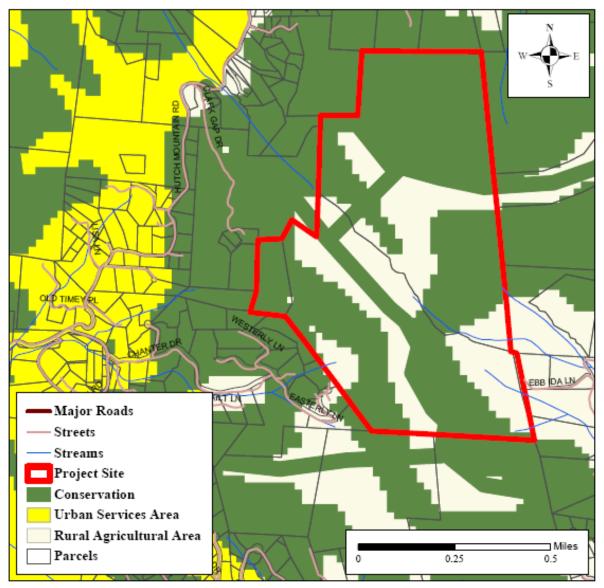
When reviewing the Master Plan it is important to consider that, due to sever topographic conditions, inadequate road access, distance from services, unique natural areas, soils that do not easily support soil drainage systems and or the proximity to existing and incompatible land uses/zoning, all land may not be suitable to be subdivided for the purpose of dense development (LDC §200A-75).

Staff has reviewed the submitted Revised Master Plan and Phase I Development Plan for Laurel Rock Reserve, taking into consideration the recommendations of the *Henderson County 2020 Comprehensive Plan* and reviewing the plan for conformance with Henderson County Land Development Code. Staff offers the following comments:

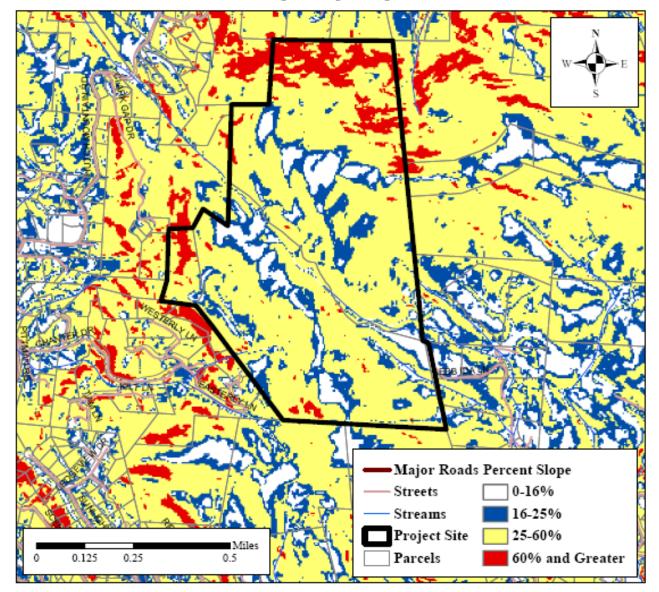
- 1. **Henderson County 2020 Comprehensive Plan (CCP).** The Future Land Use Map of the CCP shows the project site as being located within each of the following areas: Conservation Area and Rural/Agricultural Area (RAA) (See Map A: CCP Future Land Use Map).
 - (a) Conservation Area. The conservation area designation is applied to a majority of the project site, largely due to slope and a protected mountain ridge (See Map A: CCP Future Land Use Map, Map B: Slopes Map, and Map C: Protected Ridges). Slopes within the project site appear to be in excess of 25 percent, with portions having slopes in excess of 60 percent. According to the plan, a majority of the steep slope areas within the project site appear to be located in designated common area/open space and are not currently proposed to contain single-family development. The CCP states that conservation lands "are intended to remain largely in their natural state, with only limited development," and further that "such areas should be targeted for protection through regulations and incentives" (2020 CCP, Pg. 134). Under the currently approved Master Plan, 26 lots contain slopes in excess of 60 percent with a condition that where possible, the Applicant shall reconfigure lots and alter the design of the development so that slopes in excess of 60 percent remain in common area/open space. Lots which contain slopes in excess of 60 percent now include the following 21 lots: 9, 17, 23, 32, 70, 71, 91, 99-101, 119, 123-126, 129-134 (See Attachment 8, Revised Master Plan). Should the Technical Review Committee wish to recommend approval of the Revised Master Plan, Planning Staff again recommends that, where

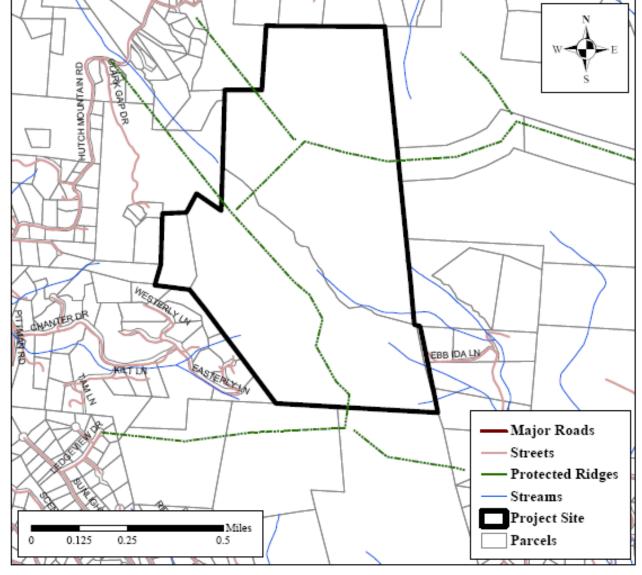
possible, the Applicant reconfigure lots and alter the design of the development so that slopes in excess of 60 percent remain in common area/open space.

Map A: CCP Future Land Use Map



Map B: Slopes Map





Map C: Protected Ridges Map

- (b) Rural Agricultural Area. The Rural Agricultural Area (RAA) designation of the Growth Management Strategy is applied to the project site. The RAA is intended to remain predominantly rural with a density of five (5) or more acres per dwelling unit (average lot sizes of five (5) or more acres per unit). According to the plan, the project would have an average density of approximately 0.44 units per acre (average lot size of 2.26 acres). The density has been reduced from the currently approved Master Plan; however, the proposed densities are higher and the lot sizes remain smaller than those recommended by the CCP. The CCP states that regulations should encourage "densities that are consistent with steep slopes, poor septic capacities, and sensitive topography." The Applicant is proposing individual septic for the lots in the development.
- 2. **Protected Mountain Ridges**. The project site appears to contain areas effected by the Mountain Ridge Protection Ordinance which states that the provisions of NCGS 113A-209 apply to all mountain ridges in Henderson County whose elevation is 500 feet or more above

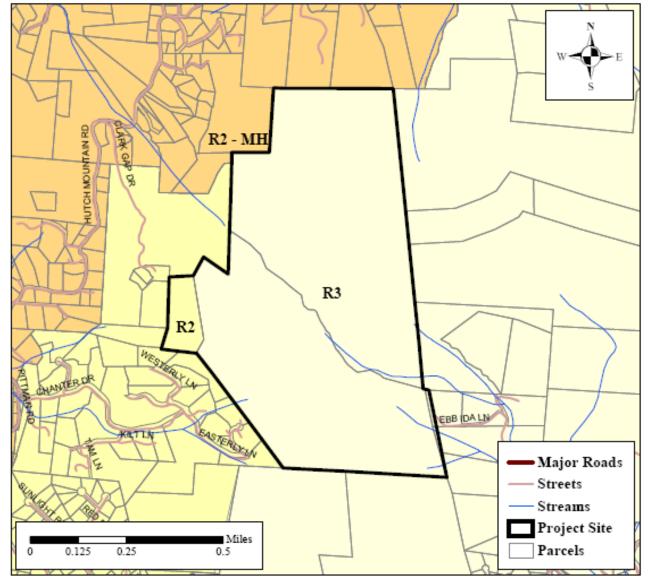
the adjacent valley floor (Map C: Protected Mountain Ridges). NCGS 113A-209 states that no county may authorize the construction of, and no person may construct, a tall building or structure on any protected mountain ridge. The definition of a tall building found in NCGS 113A-206 is any building with a vertical height of more than 40 feet measured from the top of the foundation and the uppermost point of the building. Additionally, where such foundation measured from the natural finished grade of the crest or the natural finished grade of the high side slope of a ridge exceeds three (3) feet, then such measurement in excess of three (3) feet shall be included in the 40-foot limitation provided that no such building protrudes at its uppermost point above the crest of the ridge by more than 35 feet. The area of ridge under protection is defined as the elongated crest or series of crests at the apex or uppermost point of intersection between two (2) opposite slopes or sides of a mountain, and includes all land 100 feet below the elevation of any portion of such line or surface along the crest. Planning Staff again recommends, as a condition of approval, that the Applicant shall adhere to the Mountain Ridge Protection regulations of the County which state that the provisions of NCGS 113A-209 apply to all mountain ridges whose elevation is 500 feet or more above the adjacent valley floor.

3. Chapter 200A, Henderson County Land Development Code (LDC). According to Chapter 200A, Henderson County Land Development Code (LDC) and its Official Zoning Map adopted September 19, 2007 (as amended), the proposed project site is located within both the Residential Two (R2) and Residential Three (R3) Zoning Districts (See Map D: Official Zoning Map). The R2 and R3 district allows for single-family residential development.

Tract 1, which includes 10.28 acres, is located in the R2 Zoning District. R2 allows for a standard residential density of 1 unit per acre (average lot size of 1 acre) where the slope is less than 60 percent. A total of 7.7 acres of Tract 1 are in this category, meaning a total of 7.7 units would be permitted. Where slopes are 60 percent or greater the density shall be on-half (½) the eligible density (0.5 units per acre (average lot size of 2 acres)). A total of 2.58 acres of Tract 1 are in this category, meaning a total of 1.29 units would be permitted. The total number of units permitted by Tract 1 are 8.99 (See Table 1).

Tracts 2 and 3, which include 299.57 acres, are located in the R3 Zoning District. R3 allows for a standard residential density of 0.66 units per acre (average lot size of 1.5 acres) where the slope is less than 60 percent. Tracts 2 and 3 contain slopes in excess of 60 percent, but they do not account for ten (10) percent or more of the tract, therefore the density reduction does not apply. A total of 299.57 acres of Tract 2 and 3 are in this category, meaning a total of 197.71 units would be permitted (See Table 1).

Chapter 200A would allow for a maximum of 206 units on the project site. The Revised Master Plan proposal of 137 units (reduced from the currently approved 149 units) would fall within the density permitted by Chapter 200A (See Table 1).



Map D: Official Zoning Map

Table 1: Permitted Densities

		Acreage (Acres)		Steen Sione		al Units ted (Units)	Total Units	
Zoning	Tract	Total	Slopes <60%	Slopes >60%	Restrictions Apply (Y/N)	Slopes <60%	Slopes >60%	Permitted (By District)
R2	1	10.28	7.70	2.58	Y (25.12%)	7.70	1.29	8.99
R3	2 & 3	299.57	277.54	22.03	N (7.35%)	197.71	NA	197.71
							Total Units Permitted	206.7

- 4. **Adequate Public Facilities.** LDC Article IV contains the Public Facilities Regulations (LDC Article IV) noted in LDC §200A-81 S.
 - (a) **Traffic Impact Study (TIS).** A TIS is required for the proposed development as it is a residential subdivision proposed to contain more than 100 lots/units (137 lots/units are proposed) (LDC §200A-104). The TIS must be prepared by a licensed engineer and must be submitted as part, or as a condition, of Master Plan approval (LDC §200A-104 B(1)). The Planning Board required, as a condition of the current Master Plan approval, that the Applicant conduct a TIS (prepared by a licensed engineer in accordance with LDC §200A-104 and utilizing the assumptions identified by County Staff, TRC and NCDOT) and that the Applicant provide the TIS findings/information and recommended requirements as a part of the Phase I Development Plan submittal.

Mr. James Voso, PE with Mattern and Craig, Inc. Consulting Engineers and Surveyors submitted the TIS. Staff reviewed the findings of the TRC and Planning Board and coordinated with NCDOT to define assumptions and study requirements of the TIS. The proposed report meets the requirements and satisfies the technical standards required by LDC §200A-104 requirements for a Traffic Impact Study (See Attachment 5, Traffic Impact Analysis Executive Summary and Conclusion).

The TIS made the recommendation that a right turn lane along northbound Howard Gap Road at Hutch Mountain Road is warranted based on expected volumes under current NCDOT standards. The TIS does not recommend that this improvement is necessary based on anticipated level of service volumes and safety history. Planning Staff supports construction of an additional right turn lane in order to mitigate potential impacts, especially since the volumes currently meet NCDOT standards for improvement of the roadway. Planning Staff recommends the work be coordinated with the NCDOT as part of any other scheduled improvements to Howard Gap Road.

The permit issued by NCDOT includes a provision requiring the installation of the right turning lane at Howard Gap Road, coordinated with NCDOT (See Attachment 6, NCDOT Permit). Planning Staff recommends, as a condition of Master Plan approval, the following: the turn lane be installed/constructed prior to the recordation of the 100th lot of the development OR proof of right-of-way acquisition (adequate to accommodate the proposed turn lane) by the Applicant or NCDOT and the execution of an improvement guarantee by the Applicant prior to the recordation of the 100th lot of the development. Should NCDOT and the Applicant not be able to attain the necessary right-of-way, documentation from NCDOT indicating that this is the case, including a new or revised driveway permit (which remove the turn lane installation requirement), must be submitted to Planning Staff prior to recordation of any further lots. Planning Staff shall reserve the right to refer any final plat for any lot beyond 99 to the Planning Board for approval if right-of-way cannot be acquired.

The TIS also recommends and Planning Staff supports the following: (1) that the intersection of Clark Gap Drive and Hutch Mountain Road should be improved with clearing and grading as necessary to ensure adequate sight distance as required by the NCDOT; (2) the addition of stop sign control should be placed on the Clark Gap Drive northbound approach; (3) that Clark Gap Drive should be located and constructed so as to provide adequate sight distance and width for roads within major

- subdivisions as required by LDC §200A-81; (4) that the developer provide secondary gated emergency vehicle access.
- (b) Emergency Services Impact Report (ESIR). An ESIR is required for the proposed development as it is a residential subdivision proposed to contain more than 100 lots/units (137 lots are proposed (LDC §200A-105). The Applicant has provided an Emergency Services Impact Report (See Attachment 4, ESIR). The findings of the ESIR and recommendations of County Staff or the Planning Board, may require that the proposed development be built at a maximum density of one (1) unit per (3) acres. The project site contains 309.85 acres which would allow for 103 lots/units on the project site. This would require the elimination of 34 proposed lots/units. The current Master Plan approval did not recommend that the reduction be applied to the proposed development given the following condition which should be carried forward. The Revised Master Plan is approved conditionally, given that the Applicant provide an alternate entry point, including a right-of-way and all weather access road, which would serve as an evacuation route or point of access for emergency services vehicles. The Revised Master Plan provides a 16 foot gravel road for emergency access in Phase 3 of the development (See Attachment 8, Revised Master Plan).

Development Plan Comments:

- 1. Soil Erosion and Sedimentation Control Plan. The Applicant shall submit written notice from the appropriate local agencies verifying that an Erosion and Sedimentation Control Plan has been received or a written notice from a professional land surveyor, engineer, landscape architect, architect, or professional planner certifying that no plan is required (LDC §200A-81 A).
- 2. **Fire Protection Requirements.** According to LDC \$200A-81 B(3), for any *subdivision* without a fire suppression rated water system, that either has or has access to an adequate permanent surface water supply (100,000 gallon storage in a 50 year drought), the *Applicant* shall be required to install a dry fire hydrant system, the type and location of which is to be determined by the County Fire Marshal. An all-weather access *road* for fire-fighting equipment shall be provided by the *Applicant* to this permanent surface water supply. The Planning Board required, as a condition of the current Master Plan approval, that the Applicant shall provide a pond with a surface storage area of at least 100,000 gallon storage in a 50 year drought with two (2) certified static water points (accessible by an all-weather access road) and a dry fire hydrant system, the type and location of which is to be determined by the County Fire Marshal. This condition should be extended to the Revised Master Plan approval. The Phase I Development Plan includes a 125,000 gallon pond set aside for fire suppression which is to be accessible by a proposed all-weather access road within a proposed 50 foot right-of-way (See Attachment 9, Phase I Development Plan Sheet S2).
- 3. **Private Roads.** Phase I is proposed to include private roads. Private subdivision collector roads include: Clark Gap Drive upgrade and Laurel Rock Parkway. Private subdivision local roads include: Couch Mountain Drive and Broad Bluff Way. Private subdivision limited local roads include: Braden Lane, Youngblood Way, and Shady Rise Lane. The proposed private roads (including the off-site improvements to Clark Gap Drive) appear to and must, as a condition of approval, meet the standards of LDC §200A-81 C(2). The final plat(s) must contain a note stating: *The private roads indicated on this final plat may not meet the*

<u>requirements of the North Carolina Department of Transportation for acceptance into the state road system.</u> Planning Staff proposes the following conditions to ensure the private roads meet the standards of the Land Development Code:

- a. **Lots Served**. Limited local roads are permitted to serve a maximum of 4 lots (LDC §200A-81, Table 3.1). Braden Lane currently abuts 5 lots (Lots 2, 3, 4, 7 and 8). The Applicant should indicate, and such should be a condition of approval, which of the five lots will not be permitted access from Braden Lane.
- b. Road Drainage and Culverts. Road or drainage structures shall be constructed in accordance with state roads standards. Road drainage side ditches shall be constructed with sufficient depth and width to carry the expected volume of storm water runoff (LDC §200A-81 C(3)).
- c. **Road Construction.** A professional engineer or professional land surveyor certify on the final plat that no portion of the constructed roads have grades that exceed maximum allowable grade as defined for each class of road or submit a final as-built graded center line profile showing grade and alignment for all roads (LDC §200A-81 C(4)).
- d. **Minimum Curve Radius.** Should the Applicant requests a reduction in centerline radii, that a professional engineer or professional land surveyor certify on the final plat, the existing cross slope of roadway sections where reductions in centerline radii are requested (LDC §200A-81 C(5)).
- e. **Road Intersections.** The Applicant has proposed the realignment of Clark Gap Drive near its intersection with Hutch Mountain Road (SR 1556) due to the existing intersection angle and resultant poor sight distance. The current Master Plan approval is conditional on the following: (1) the realignment of Clark Gap Drive meet the requirements of LDC §200A-81 C(6) (intersections with angles of 75 to 90 degrees preferred); (2) intersection angels must be shown on the first Development Plan; and (3) the Applicant provide the appropriate permit for realignment from NCDOT with the first development plan These conditions should be extended to the Revised Master Plan approval.
 - The Applicant has provided a copy of the appropriate permit from NCDOT regarding the realignment of Clark Gap Drive (See Attachment 6, NCDOT Driveway Permit) and the intersection appears to meet the requirements of LDC §200A-81 C(6). The proposed intersections within Phase I also appear to meet the requirements of LDC §200A-81 C(6).
- f. **Gates.** Phase I indicates that an entry gate will be located on the project site. The Applicant should become familiar with the Entry Gate provisions of Chapter 200A (LDC §200A-81 C(7)). All entry gates shall be constructed and maintained as required by and in accordance with Chapter 200A and Chapter 89 of the Henderson County Code, *Entry Gates*.
- g. **Dead Ends, Cul-de-sacs and Turnarounds.** The Applicant has proposed branch turnarounds at the end of Braden Lane, Shady Rise Lane, and Broad Bluff Way; and a cul-de-sac at the end of Couch Mountain Drive. The cross sections shown on Development Plan Sheet RT2 (Attachment 9) appear to meet the requirements of LDC §200A-81 C(8). No turn around is required at the end of Youngblood Way as

the road is less than 300 feet in length. The reviewing agency may require additional turnarounds at intermediate locations along dead end roads with a centerline length of greater than 2,500 feet (LDC §200A-81 C(8). Couch Mountain Drive is approximately 2,800 feet in length and does not provide an alternative turnaround. The TRC may recommend as a condition of approval that the Applicant provide an alternative turnaround at an appropriate location along the proposed road.

- 4. **Shoulder Stabilization.** All areas disturbed by the construction of a private road, including cut and fill slopes, shoulders and ditch banks, shall be seeded to stabilize the soil and prevent erosion. Seeding should be done as soon as feasible after road construction (LDC §200A-81 E).
- 5. **Road Name Approval.** Proposed road names for a private and/or public road shall be preapproved by Henderson County in accordance with Chapter 142 of the Henderson County Code, Property Addressing (LDC §200A-81 F).
- 6. **Subdivision Names.** The final plat shall contain certification that the public records of the County have been searched and the proposed subdivision name meets the standards set forth in this Chapter (LDC §200A-81 G).
- 7. **Road Frontage and Existing Off-Site Access.** Any tract of land to be subdivided must have frontage on an existing public (state-maintained) road or a private right-of-way to the public road (LDC §200A-81 K). The project site does not have frontage on a public road or an existing private right-of-way to a public (state-maintained) road. The plan proposes a right-of-way extending approximately 2,500 feet from the project site, through two (2) other properties (PIN 9662-81-0633 owned by Thelma J. McMinn and PIN 9662-72-5751 owned by the Applicant).

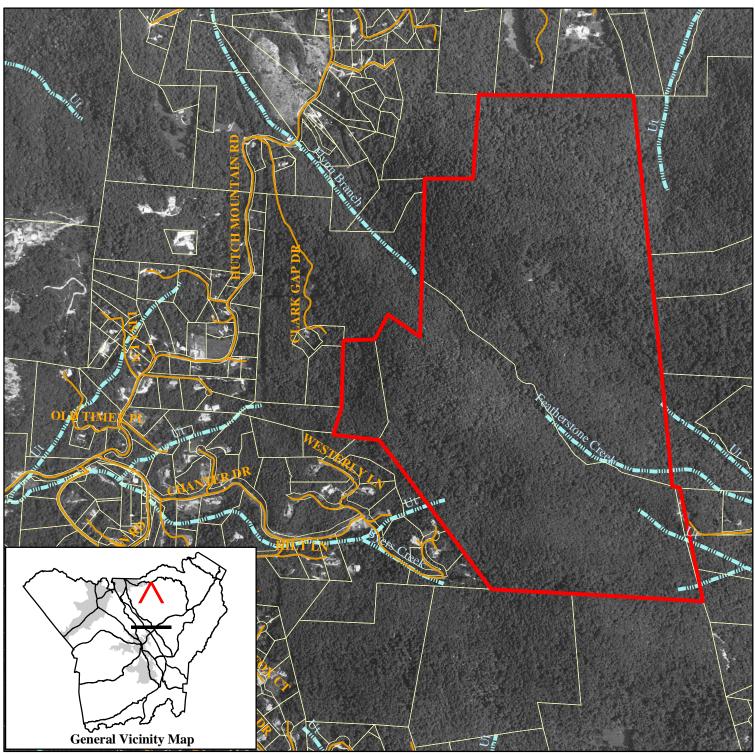
In certain areas additional right-of-way will be applied to and expand the existing right-of-way for Clark Gap Drive. Clark Gap Drive, which connects Hutch Mountain Road (SR 1556) to the proposed right-of-way through the McMinn Property, is a private road with a 30 foot right-of-way. The Applicant is proposing to add an additional 20 feet of right-of-way to Clark Gap Drive in order to conform with the standards of LDC §200A-81 J. The provision of this additional right-of-way is a condition of the current Master Plan approval and should be extended to the Revised Master Plan approval.

The current Master Plan approval requires the Applicant to provide, prior to or at the time of the first Development Plan submittal, a deeded and recorded right-of-way which meets the width requirements of Chapter 200A (Article III, Table 3.1), from Hutch Mountain Road (SR 1556) to the subject property. This condition should be extended to the Revised Master Plan approval. The Applicant has provided a deed for a 60 foot right-of-way through the McMinn property (See Attachment 7, Deeded Right-of-Way).

The current Master Plan approval is conditional on the Applicant upgrading Clark Gap Drive, on the portion where the additional right-of-way is provided, to meet the minimum standards of Chapter 200A (Article III, Table 2.1) as a condition of first Development Approval. Planning Staff recommends that such be a condition of the Phase I Development Plan approval.

The current Master Plan approval provides the condition that the Applicant provide the appropriate cross section for Clark Gap Drive with the Phase I Development Plan submittal. This condition should be extended to the Revised Master Plan approval. The Applicant has

- provided the appropriate cross section (See Attachment 9, Phase I Development Plan Sheet RT1).
- 8. **Stormwater Drainage.** LDC §200A-81 L requires that, where the drainage of the subdivision does not follow the natural drainage of the property, the Applicant shall design such new drainage systems, including swales, ditches, pipes, culverts, detention ponds, lakes or similar devices to minimize any adverse effects. Further, an easement shall be reserved on site by the Applicant, or otherwise provided, conforming to the lines of any drainageway into which natural runoff has been diverted. The Applicant has provided drainage easements as appropriate with one exception. The Applicant has not provided for a drainage easement for one of two drainage areas on Lot 28. <u>Planning Staff recommends</u>, as a condition of approval, that the Applicant submit a revised Phase I Development Plan providing the necessary drainage easement on Lot 28.
- 9. **Lot Configuration and Frontage.** The Applicant has proposed that Lot 11 be a flag lot. Flag lots or lots which only have a narrow strip of land fronting the lot on a road may be approved by the reviewing agency, but only under unusual circumstances. Planning Staff has not identified an unusual circumstance which would warrant granting this flag lot. <u>Planning Staff recommends</u>, as a condition of approval, that the Applicant submit a revised Phase I <u>Development Plan reconfiguring Lot 11 such that the lot is not a flag lot</u>.
- 10. **Notice of Farmland Preservation District.** The proposed development lies within one-half (½) mile of a Farmland Preservation District. A note must be included on the final plat which states that such property lies within one-half (½) mile of land in a Farmland Preservation District.
- 11. **Street Tree Requirements.** Street trees shall be required for all major subdivisions (LDC §200A-81 R). Trees shall be required at a rate of one (1) large deciduous tree per 50 feet of property abutting an internal road (LDC §200A-145). Trees shall be placed within the right-of-way or within 20 feet of the edge of the right-of-way and may be placed in groups with a minimum spacing of no less than 15 feet and a maximum spacing of no more than 65 feet (LDC §200A-146). The Applicant has proposed 199 of the required 204 trees. Planning Staff recommends, as a condition of approval, that the Applicant submit a revised Phase I Development Plan to include the five (5) required additional trees.
- 12. **Miscellaneous Advisory Provisions.** The Applicant should become familiar with the Miscellaneous Advisory Provisions of Chapter 200A (LDC §200A-81 S).
- 13. **Final Plat Requirements.** The Final Plat(s) must meet the requirements provided by the Planning Department whenever a subdivision of land occurs (LDC §200A-311 B(2)).



Laurel Rock Reserve

DEVELOPER & OWNER: Couch Mountain Properties, LLC

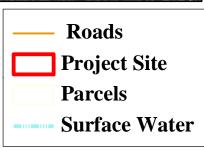
AGENT: Eric McAbee, PLS

SURVEYOR: McAbee & Associates Professional Land Surveyors

ZONING: R2 and R3 WATERSHED: None

WATER SYSTEM: Individual Wells SEWER SYSTEM: Individual Septic

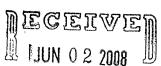
ROAD SYSTEM: Private





HENDERSON COUNTY SUBDIVISION APPLICATION FORM

(Please fill out <u>all</u> applicable items)



SUBDIVISION INFORMATION	琛 (JON 0 S 2008
Subdivision Name: Laurel Rock Reserve - Ph	ase 1
Subdivision Type (Circle One):	Minor Non-Standard Special
Proposed Use of Property (Circle One): Residential	Commercial Industrial
Conservation Subdivision: Yes No	Gated entrance to property: Yes No
Existing Number of Lots:	Total Number of Proposed Lots:50
Total Number Proposed Units:	Proposed Density (units per acre):
Road System: () Public () Private	() Combination Public and Private
Water System: () Individual () Community	() Municipal
Sewer System: (Individual () Community	() Municipal
PARCEL INFORMATION 9462. 80-3323 9661.99-7188 PIN: 9672. 01-2875 Total Acreage: 4122 Location of property to be divided: Conch Mountain	6 Ke Total 4c-Phaz 1 Deed Book/Page: 1345/341 Township Edneyville off Clark Gap Drive & Hutch Mtn Rd
Zoning District: R2 & R3	Fire District: Fletcle-
Water Supply Watershed: N/A	School District: Fletcle- (North Henderson High)
Any portion of property within or containing the followin	g:
Floodplain or floodway: Yes No Perenni	
Protected mountain ridges: Yes No Cemeter	\sim
	Yes No
Adjacent to a Farmland Preservation District:	Yes No
CONTACT INFORMATION	
Property Owner:	
Name: LARK Properties, Inc.	Phone: 828. 684. 3225
Address: Po Box 2468	City, State, Zip: Fairview, NC 28730
Applicant:	
Name: LARK Properties, Inc	Phone: 828.684.3225
Name: LARK Properties, Inc. Address: Po Box 2468	City, State, Zip: Fairie, NC 28730
Agent: Agent Form (Circle One): Yes No	
Name: ERIC MCABEE PLS	Phone: 828.628.1295
Address: 3 MCABEE TRAIL	City, State, Zip: FAIRVIEW, NC 28730
Plan Preparer:	
-	Phone: 828.628.1295
Name: MCABEE + ASSOCIATE6, PA Address: 3 MCABEE TRAIL	City, State, Zip: Farrier, NC 28730
Henderson County.	curate and is in conformance with the Subdivision regulations of
ERIC MIABEE Ein S	MM 5/1/08
	icant (Owner or Agent) Date

00	County Use Onl	ly	
Paid: 550000	Method: Check	Final Plat Approved On:	
			Page 1 of 1

Fee: {_ ___

Attachment	4
1 LUUCIIIIIOIIU	•

Application No.

	HENDERSO	N COUN	ГҮ	
EMERCENCY	V SERVICES	IMPACT	REPORT	FORM

In accordance with §200A-105, an Emergency Services Impact Report shall be required for subdivisions proposing one-hundred (100) lots/units or more, or subdivisions proposing more than 50 units located more than 5 road miles from a fire station and shall be submitted as part of the Master Plan approval.

Subdivision N	ame: Laure	1 ROCK	Reserve		- Angeling and Ang		
Number of Pro	posed Lots: 14	19					
Fire Insurance	District: Fle	tcher			(Nam	e or No	t Applicable (NA))
1. Distanc	ce from Nearest	Fire Stati	on: 3,57	(Road M	(liles)		•
2. Distanc	ce from Nearest	EMS Sta	tion: 2.91	Road M	liles)		
EMS Station F	Response Time =	=((2.91	_(result from 2)) ÷	35 mph]	× 60 minute	s = <u>4.</u>	99 (Minutes)
			p highlighting the r				1 15
Route Road N	ames and Classi	fications	(Local, Collector, T	horough		way, Bo	outevard):
	•				Number of Passing		Posted
	Names		Classifications		Areas		Speed Limit(s)
1. Hutch	Mountain Road	and	Collector	and	<u> </u>	and	35
			Collector		0	and	25
	8		Collector			and	_35_
			Local		0	and	Not Posted
5		and	12.120.230.230.230	and		and	
	(If addi	tional spa	ce is needed you ma	ay attacl	n additional sl	neets)	
Water resource	es for fire suppr	ession av	ailable: <u>No</u>	(Y/N)			
If Yes:							
1. Type o	of water source (circle one	e) Static or Pre	ssurize	1		
2. Hydra	nts:						
a.	Number:	-					-
ь.	Maximum Space	cing:					
3. Capac	ity:						
4. Flow l	Rate:		(Gallons per Mir	nute)			
5. Pressu	•						
a.	Static Pressure	•					
ь.	Residual Press	ure:					
Interested in I	Providing a new	Fire or E	MS Substation?	No	(Y/N)		

EiSm

A proposed residential development (Laurel Rock Reserve) consisting of 149 single family lots is planned in the vicinity of the intersection of SR 1006 (Howard Gap Road) and SR 1556 (Hutch Mountain Road in Henderson County. Build-out of the development is estimated to occur by the year 2013.

One full-movement access point is proposed to serve the development along Clark Gap Drive, a private road. Clark Gap Drive will be improved to provide development access to SR 1556 (Hutch Mountain Road). The vast majority of the traffic projected to frequent the development is expected to come from SR 1556 (Hutch Mountain Road) eastbound.

From a capacity and level-of-service standpoint, this traffic impact study (TIS) has shown that it is reasonable to conclude that the proposed development should <u>not</u> have an adverse impact on the surrounding roadway network.

Study findings/recommendations at select locations as described below:

Howard Gap Road at Hutch Mountain Road:

- Expected to operate at LOS "C" or better under build-out conditions
- Northbound Howard Gap Road right turn lane warranted based on expected volumes
- No crash history, very acceptable v/c ratios, 95th percentile queue lengths without addition of right turn lane.

Clark Gap Drive at Hutch Mountain Road:

- Expected to operate at LOS "A" under build-out conditions
- Eastbound Hutch Mountain Road right turn taper warranted under future traffic volumes
- Acceptable delay, v/c ratio, 95th percentile queue length without additional right turn taper
- Intersection will need to be improved through grading/clearing to ensure adequate sight distance meeting NCDOT/County standards is provided
- Install stop sign control along Clark Gap Drive

Proposed access point onto Clark Gap Drive:

 Locate/construct to provide adequate sight distance as required by the NCDOT/County

Clark Gap Drive

 Improve Clark Gap Drive to a two-lane, two-way roadway with a minimum 18'feet paved surface and appropriate shoulders

A summary of these mitigation improvements can be found on Figure 8 of this report.

Introduction

A proposed residential development (Laurel Rock Reserve) consisting of 149 single-family lots is planned in the vicinity of the intersection of SR 1006 (Howard Gap Road) and SR 1556 (Hutch Mountain Road) in Henderson County. Build out of the development is estimated to occur by the year 2013.

One full-movement access point is proposed to serve the development along Clark Gap Drive. Clark Gap Drive, a private road, will be upgraded and paved providing Laurel Rock Reserve direct access onto SR 1556 (Hutch Mountain Road). The vast majority of the traffic projected to frequent the development is expected to come from SR 1556 (Hutch Mountain Road) eastbound.

According the current North Carolina Department of Transportation (NCDOT) guidelines, a traffic impact study is required for any project that generates more than 3,000 daily trips as determined by the latest edition of the Trip Generation Manual that published by the Institute of Transportation Engineers (ITE). According to current Henderson County regulations, a traffic impact study (TIS) is required for all projects that will generate 1,000 or more vehicles per day or 100 or more peak hour trips as determined by the current edition of the Trip Generation Manual. Since the proposed development is expected to generate 1,501 daily trips, NCDOT will not be requiring a study. Since the proposed development is expected to generate 113 trips and 154 trips during the am and pm peak hours respectively,

Henderson County is requiring a study. Mattern & Craig met with County staff on Friday, December 28, 2007 in order to discuss the parameters of the traffic study. At that meeting, it was agreed upon that the study area would include the intersection of SR 1006 (Howard Gap Road) and SR 1556 (Hutch Mountain Road). Also, the intersection of Hutch Mountain Road and Clark Gap Drive would be analyzed as well as all proposed access points. In addition, it was determined that all the intersections identified in the study area would be analyzed during the am and pm peak hour during a typical weekday using a growth rate of four (5) percent for a period of five (5) years.

This study is based information obtained during a typical weekday. According to the 2001 Traffic Control Devices Handbook that is published by the Institute Transportation Engineers (ITE). typical weekday is interpreted to be a Tuesday, Wednesday. or Thursday during a normal work week representing traffic that is usually and repeatedly found at the intersection.

Mattern & Craig Page 2

Conclusions/Suggestions

As stated in the Introduction, Henderson County has requested that a traffic impact study (TIS) be prepared to analyze the effects of the Laurel Rock Preserve development (149 single-family lots along Hutch Mountain Road) on the surrounding roadway network.

From a capacity and level-of-service standpoint, this traffic impact study (TIS) has shown that it is reasonable to conclude that the proposed development should <u>not</u> have an adverse impact on the surrounding roadway network. Specific findings and recommendations are as follows:

For the intersection of Howard Gap Road and Hutch Mountain Road, a right turn lane along northbound Howard Gap Road would be warranted under future conditions based on expected volumes. However, the capacity/LOS analyses indicate the minor approaches and movements are expected to operate at acceptable levelsof-service (LOS "C" or better) with the addition of the site-generated traffic. Since the intersection is expected to function adequately and there does not appear to be a crash history at this location (no reported crashes over a three year period), the addition of a right turn lane along northbound Howard Gap Road does not appear to be necessary.

For the intersection of Hutch Mountain Road and Clark Gap Drive, a right turn taper would be warranted under build-out conditions along eastbound Hutch Mountain Road. However, the capacity/LOS analyses for this intersection indicate the minor approach is expected to operate at very

acceptable levels of service (LOS "A") with the addition of the site-generated traffic. Based on expected LOS, v/c ratios, and 95th percentile queue lengths, a right turn taper does not appear to be necessary at this location. The intersection of Clark Gap Drive and Hutch Mountain Road should be improved through clearing/grading as necessary to ensure adequate sight distance as required by the NCDOT and the County is satisfied. Also, stop sign control should be placed on the Clark Gap Drive northbound approach.

If the county ultimately decides to request the addition of auxiliary turn lanes, available right-of-way would need to be investigated.

For the **proposed access point onto Clark Gap Drive**, the access point should be located and constructed so as to provide adequate sight distance as required by the NCDOT and Henderson County.

Clark Gap Drive, currently a private single-lane soil driveway, will need to be upgraded to a two-lane, two-way paved facility with about 18-feet minimum of paved surface and appropriate grassed shoulders.

Also, the internal roadway network will be a privately-maintained system and will be gated at its main access on Clark Gap Drive.

A summary of these suggested mitigation improvements can be found on Figure 8 of this report.



STATE OF NORTH CAROLINA DEPARTMENT OF TRANSPORTATION

Michael F. Easley
GOVERNOR

Lyndo Tippett Secretary

June 2, 2008

Mr. Eric McAbee McAbee & Associates, Inc. 3 McAbee Trail Fairview, NC 28730 1 IJUN 0 3 2008

BY:

Re:

Driveway Permit Laurel Rock Reserve Henderson County SR 1556

Dear Mr. McAbee:

The attached driveway permit has been approved and construction may begin immediately. Construction shall be according to the attached <u>Standard Special Provisions For Driveways</u> and shall include <u>Project Special Provisions</u> and the following provision as noted below:

- 1. Proposed driveway radius is not to cross the property line. See note in red on plans.
- 2. A right turning lane will be required on Howard Gap Road at the intersection of Howard Gap Road and Hutch Mountain Road. This is to be constructed at the expense of the Lark Properties, Inc.. Mr. Charles L. Flowe, PE of TGS Engineers is to be contacted to coordinate the required right turning lane to eliminate conflict with NCDOT's future widening project of Howard Gap Road (SR 1006). Mr. Flowe can be contacted at 919-319-8850, ext. 114.

The current property owner at the intersection of Howard Gap Road and Hutch Mountain road is to be notified of the required construction before work can begin.

Fax: (828)891-5026

T. Sell, FE

- 3. Proposed driveway is to be built according to the attached Driveway Turnout grades sheet, Figure 6, Shoulder Section.
- 4. A minimum sight distance of 350 ft. in bother directions is required at the Laurel Rock Reserve entrance.
- 5. All lots are to be served internally.

Please refer any questions you might have to Beth Tingle, Transportation Technician IV of my staff at 828-891-7911

Sincerely,

Mark T. Gibbs, PE District Engineer

MTG/bt

Cc Joel B. Setzer, PE, Division Engineer(cover letter only)

FILED IN HENDERSON COUNTY REGISTER OF DEEDS OFFICE. NEDRAW. MOLES, REGISTER					
DATE:	9-26-07	TIME:	4:050.m.		
EXCISE '	TAX STAMP:				
воок:_	/335	PAGE:	491		

PREPARED BY: RETURN TO:

EDWARD L. HARRELSON
COINER, HARRELSON & SHELTON, P.A.
ATTORNEYS AT LAW
206 THIRD A VENUE WEST
HENDERSONVILLE, N.C. 28739

DECEIVE LUN 0 2 2008

PY:----

Stamps: \$ 0.00

STATE OF NORTH CAROLINA COUNTY OF HENDERSON

GENERAL WARRANTY DEED RIGHT OF WAY EASEMENT

THIS DEED, made this the <u>26 12</u> day of <u>September</u> 2007, by and between THELMA J. McMINN (unmarried), and OLLIE E. McMINN (unmarried), of the County of Henderson, State of North Carolina, hereinafter called Grantor, and GLORIA Y. ANDERSON and husband, RICHARD E. ANDERSON, of the State of North Carolina, hereinafter called Grantee, whose address is: 2 Holt Circle, Fletcher, NC 28732.

WITNESSETH:

WHEREAS, Ollie McMinn and Thelma McMinn are owners of a tract of land described at Deed Book 405 at Page 105 of the Henderson County Register of Deeds records; and

WHEREAS, by agreement for consideration, the Grantee and the Grantor have agreed to establish a non-exclusive right of way for ingress, egress and regress and for common household utilities over a sixty (60) feet wide strip, the centerline of which is described herein; and

WHEREAS, the Grantor now desires to sell and convey a right of way for ingress, egress and regress and for common household utilities over a sixty feet wide strip, thirty feet to either side of the line herein described;

WHEREAS, this non-exclusive right of way shall be for the benefit of the Grantees, their heirs and assigns, and shall serve those tracts of the Grantee's property more particularly described at Deed Book 1067 at page 152 of the Henderson County Registry; and

WHEREAS, notwithstanding the inclusion herein of an easement for common household utilities, the Grantees agree that any power, cable or telephone lines installed within the easement shall be installed underground.

NOW, THEREFORE, Grantor, for and in consideration of the sum of Ten Dollars (\$10.00) and other good and valuable considerations to him paid by Grantee, receipt of which is hereby acknowledged, does give, grant, bargain, sell and convey unto Grantee, their heirs and assigns, in fee simple, the following described property located in Hoopers Creek Township, Henderson County, North Carolina:

BEING an easement for a right of ingress, egress and regress and for common household utilities, measuring sixty (60) feet in width and measured thirty feet to either side of a line described as follows: (which leads from the Couch Mountain Properties, LLC property shown on Plat Slide 6152 in the office of the Henderson County Register of Deeds to the Grantee's property described at Deed Book 1067 at Page 152, Henderson

County Registry, and which connects the Grantee's property to the Hutch Mountain Road.

BEGINNING at a point in the southern line of Couch Mtn. Properties, LLC (Deed Book 1284 at Page 233) which is a common line with Ollie McMinn and Thelma McMinn (Deed Book 405 Page 105) which BEGINNING point stands South 83 deg. 11 min 06 sec East 30.00 feet from the southwestern corner of the property described as Tract II, 1.38 acres, as shown on Plat Slide 6152 (plat entitled "Recombination of the William Keller and wife Vickie Keller Property), which is a common corner with William S. McMinn (Deed Book 494 at Page 83) and with Ollie McMinn and Thelma McMinn (Deed Book 405 Page 105) all references to the Henderson County Registry, thence from said BEGINNING point the following calls and distances, which constitute the centerline of a sixty (60) feet wide right of way as follows:

South 13 deg 35 min 27 sec East 30.91 feet, thence South 11 deg 54 min 21 sec East 74.42 feet, thence

South 15 deg 08 min 33 sec East 76.10 feet, thence

South 17 deg 21 min 25 sec East 59.96 feet, thence

Following a curve to the left on a circle with a radius of 50.00 feet an arc Tength of 30.91 feet North 35 deg 04 min 08 sec West 30.42 feet, thence

*JUN 0 2 2008

Following a curve to the right on a circle with a radius of 110.00 feet an arc length of 17.31 feet North 02 deg 16min 21 sec East 17.30 feet, thence

Following a curve to the right on a circle with a radius of 110.00 feet an arc length of 165.01 feet North 41 deg 16 min 21 sec East 149.97, thence

North 84 deg 14 min 52 sec East 25.66 feet, thence

Following a curve to the right on a circle with a radius of 120.00 feet an arc length of 7.01 feet North 82 deg 34 min 26 sec East 7.01 feet, thence

North 80 deg 54 min 00 sec East 37.99 feet, thence

Following a curve to the right on circle with a radius of 90.00 feet an arc length of 99.61 feet South 67 deg 23 min 35 sec East 94.60 feet, thence

South 35 deg 41 min 09 sec East 98.59 feet, thence

Following a curve to the right on a circle with a radius of 200.00 feet with an arc length of 103.48 feet South 20 deg 51 min 49 sec East 102.33, thence

South 06 deg 02 min 28 sec East 75.17 feet, thence

Following a curve to the left on a circle with a radius of 90.00 feet with an arc length of 130.10 feet South 47 deg 27 min 15 sec East 119.07, thence

South 88 deg 52 min 02 sec East 128.82 feet, thence

Following a curve to the right on a circle with a radius of 300.00 feet with an arc length of 92.86 feet South 80 deg 00 min 01 sec East 92.49 feet, thence

South 71 deg 08 min 00 sec East 377.19 feet, thence

Following a curve to the right on a circle with a radius of 150.00 feet with an arc length of 44.17 feet South 62 deg 41 min 54 sec East 44.01 feet, thence

South 54 deg 15 min 47sec East 147.67, thence

Following a curve to the right on a circle with a radius of 60.00 feet with an arc length of 127.39 feet South 06 deg 33 min 32 sec West 104.77 feet, thence

South 67 deg 22 min 51 sec West 163.24 feet, thence

Following a curve to the left on a circle with a radius of 90.00 feet with an arc length of 114.85 feet South 30 deg 49 min 19 sec West 107.22 feet, thence

South 05 deg 44 min 13 sec East 146.37 feet, thence

Following a curve to the left on a circle with a radius of 200.00 feet with an arc length of 52.20 feet South 13 deg 12 min 48 sec East 52.05 feet, thence

South 20 deg 41 min 23 sec East 110.97

to a point in the line of the Grantees and further being for the benefit of the Grantees' property more particularly described at Deed Book 1067 at Page 152 of the Henderson County Registry.

It is agreed and understood between the parties hereto that Grantors shall have no responsibility to contribute to the cost of construction and/or maintaining the improvements within the right-of-way above granted; however, Grantors agree that any successor in interest to the property owned by Grantors shall be obligated to contribute to the cost of maintaining improvements once constructed within such right-of-way. The parties agree that their successors shall share on a pro-rata basis per property served in the maintenance and upkeep of the road in an all-weather passable condition.

TO HAVE AND TO HOLD the above described premises, with all privileges and appurtenances thereunto appertaining unto Grantee, their heirs and/or successors and assigns, in fee simple.

Grantor covenants with Grantee that Grantor is seized of the premises in fee simple, has the right to convey the same in fee simple, that title is marketable and free and clear of all encumbrances, and that Grantor will warrant and defend the title against the lawful claims of all persons whomsoever except for the exceptions herein stated.

Subject to restrictions, easements, rights of way of record and for ad valorem taxes for the current year.

IN WITNESS WHEREOF, Grantor has hereunto set his hand and seal, the day and year first above written.

THELMA J. McMINN by OLLIE E. McMINN, her attorney in fact

JUN 0 2 2008

Ollie M. Minn (Seal

STATE OF NORTH CAROLINA COUNTY OF HENDERSON

I, Edward L. Harrelson, do hereby certify that OLLIE E. McMINN, attorney in fact for THELMA J. McMINN, personally appeared before me this day, and being by me duly sworn, says that she executed the foregoing and annexed instrument for and in behalf of THELMA J. McMINN, and that the authority to execute and acknowledge said instruments are contained in instruments duly executed, acknowledged, and being recorded in the office of the HENDERSON County, State of North Carolina, Register of Deeds, on the 14th day of June, 2006, Deed Book 1277 at Page 560, and that this instrument was executed under and by virtue of the authority given by said instruments granting her power of attorney; that the said OLLIE E. McMINN acknowledged the due execution of the foregoing and annexed instrument for the purposes therein expressed for and in behalf of the said THELMA J. McMINN.

Witness my hand and official seal this the 26 day of Septen



Notary Public

STATE OF MODTH CADOLINA

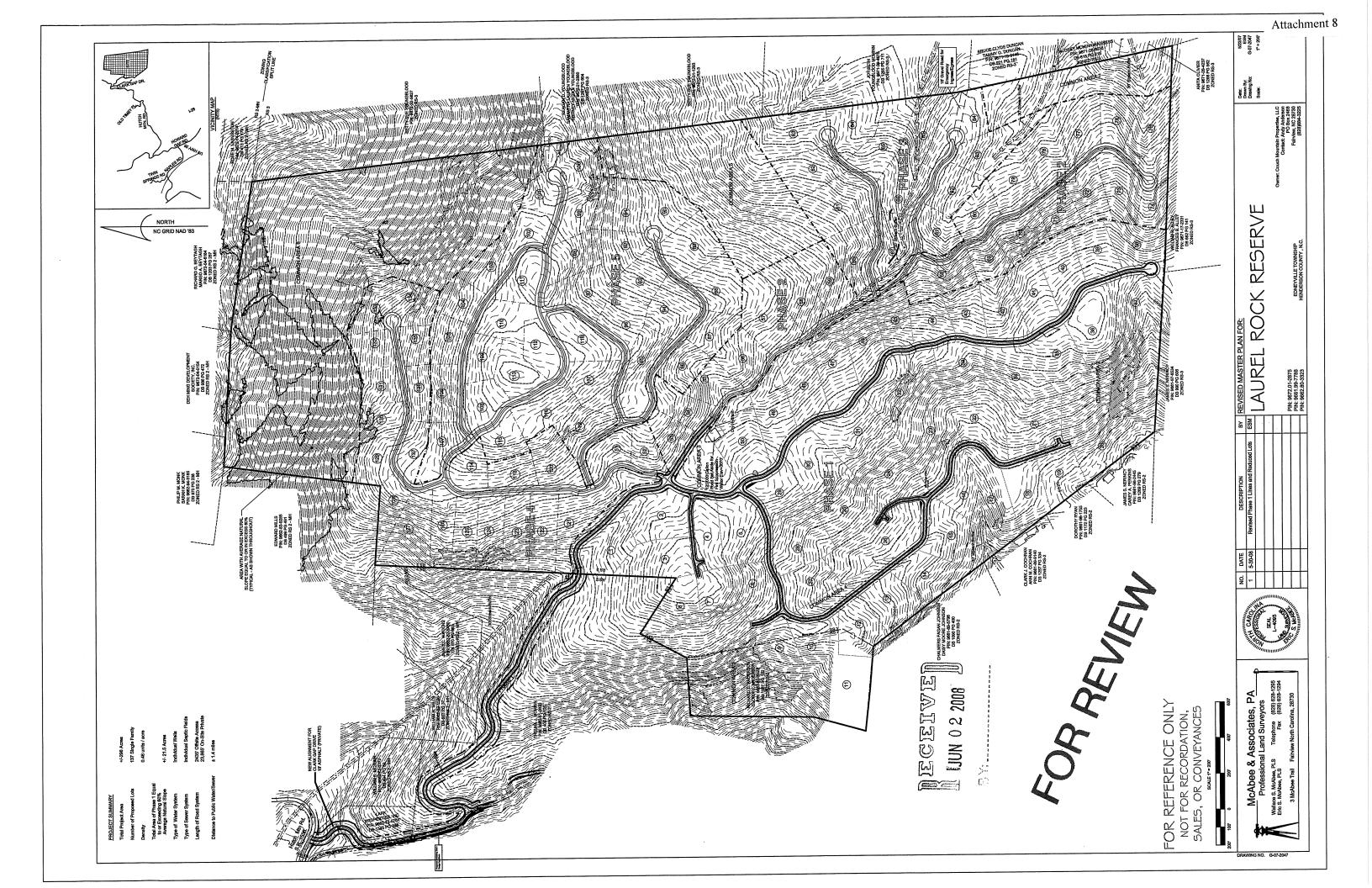
STATE OF NORTH CAROLINA COUNTY OF HENDERSON

I, Edward L. Harrelson, a Notary Public, do hereby certify that OLLIE E. McMINN, Grantor, personally appeared before me this day and acknowledged the due execution of the foregoing instrument. Witness my hand and official seal this the 26 day of September, 2007.



Notary Public

My commission expires: January 17, 2010.



PHASE 1 - LAUREL ROCK RESERVE

EDNEYVILLE TOWNSHIP, HENDERSON COUNTY NORTH CAROLINA

APRIL 28, 2008


DEVELOPMENT PLAN

JUN 0 2 2008

SHEET INDEX

S1 S2 S3 G1 G2 G3 RT1 RT2 RP1 RP2 RP3 RP4 RP5 RP6 RP7	SITE PLAN - SHEET 1 SITE PLAN - SHEET 2 SITE PLAN - SHEET 3 SITE GRADING PLAN - SHEET 1 SITE GRADING PLAN - SHEET 2 SITE GRADING PLAN - SHEET 3 TYPICAL ROAD SECTIONS TYPICAL ROAD SECTIONS VERTICAL ROAD PROFILES - SHEET 1 VERTICAL ROAD PROFILES - SHEET 2 VERTICAL ROAD PROFILES - SHEET 3 VERTICAL ROAD PROFILES - SHEET 4 VERTICAL ROAD PROFILES - SHEET 5 VERTICAL ROAD PROFILES - SHEET 6 VERTICAL ROAD PROFILES - SHEET 7
---	--





McAbee & Associates, PA
Professional Land Surveyors
Wallace S. McAbee, PLS
Eric S. McAbee, PLS
Telephone (828) 828-1295
Fax (828) 628-1294
3 McAbee Trall Fairview North Carolline, 28730

OWNER/DEVELOPER:

LARK PROPERTIES, INC. CONTACT: ANDY ANDERSON PO BOX 2468 FAIRVIEW, NC 28370

828.684.3225

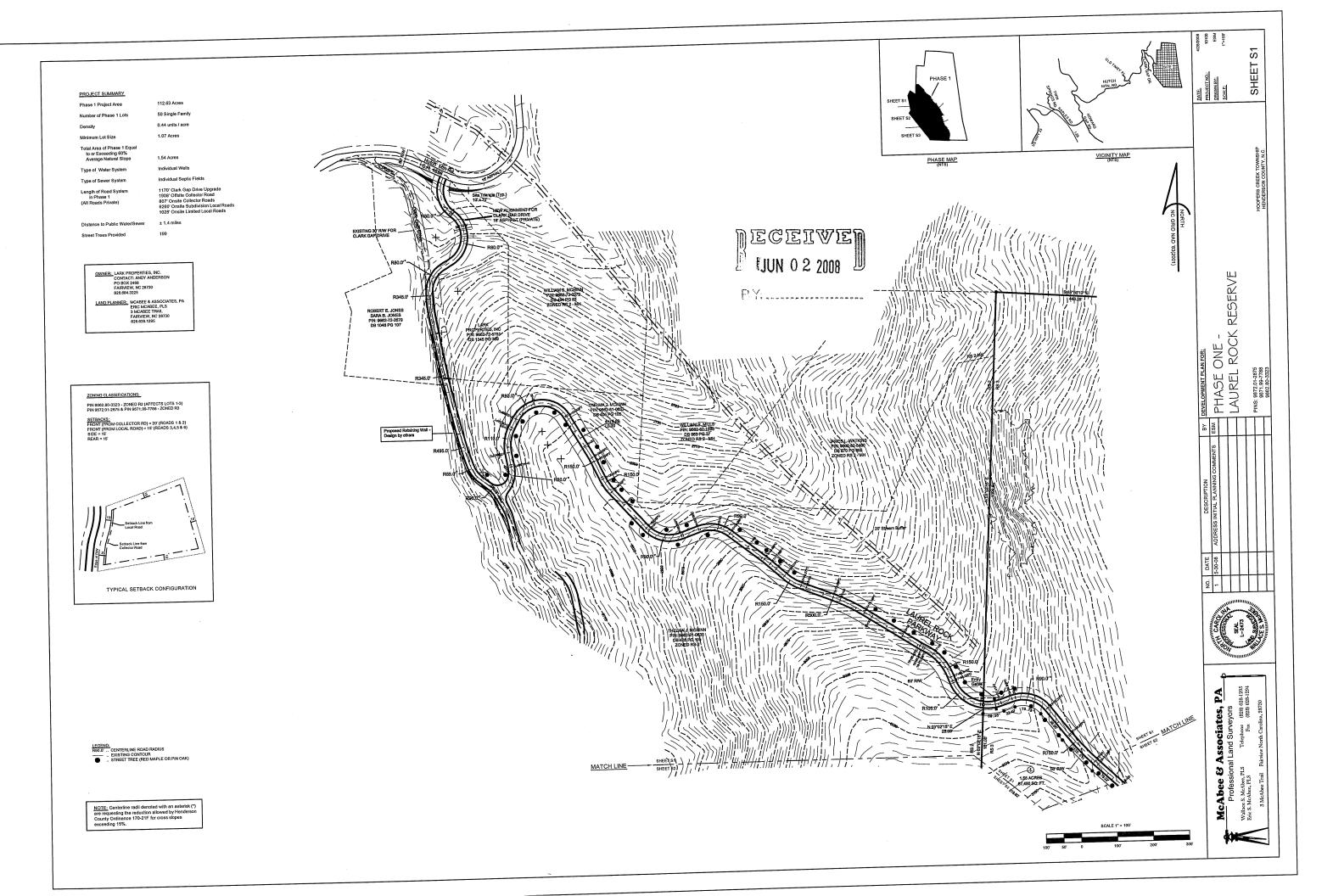
LAND PLANNER &: LAND SURVEYOR

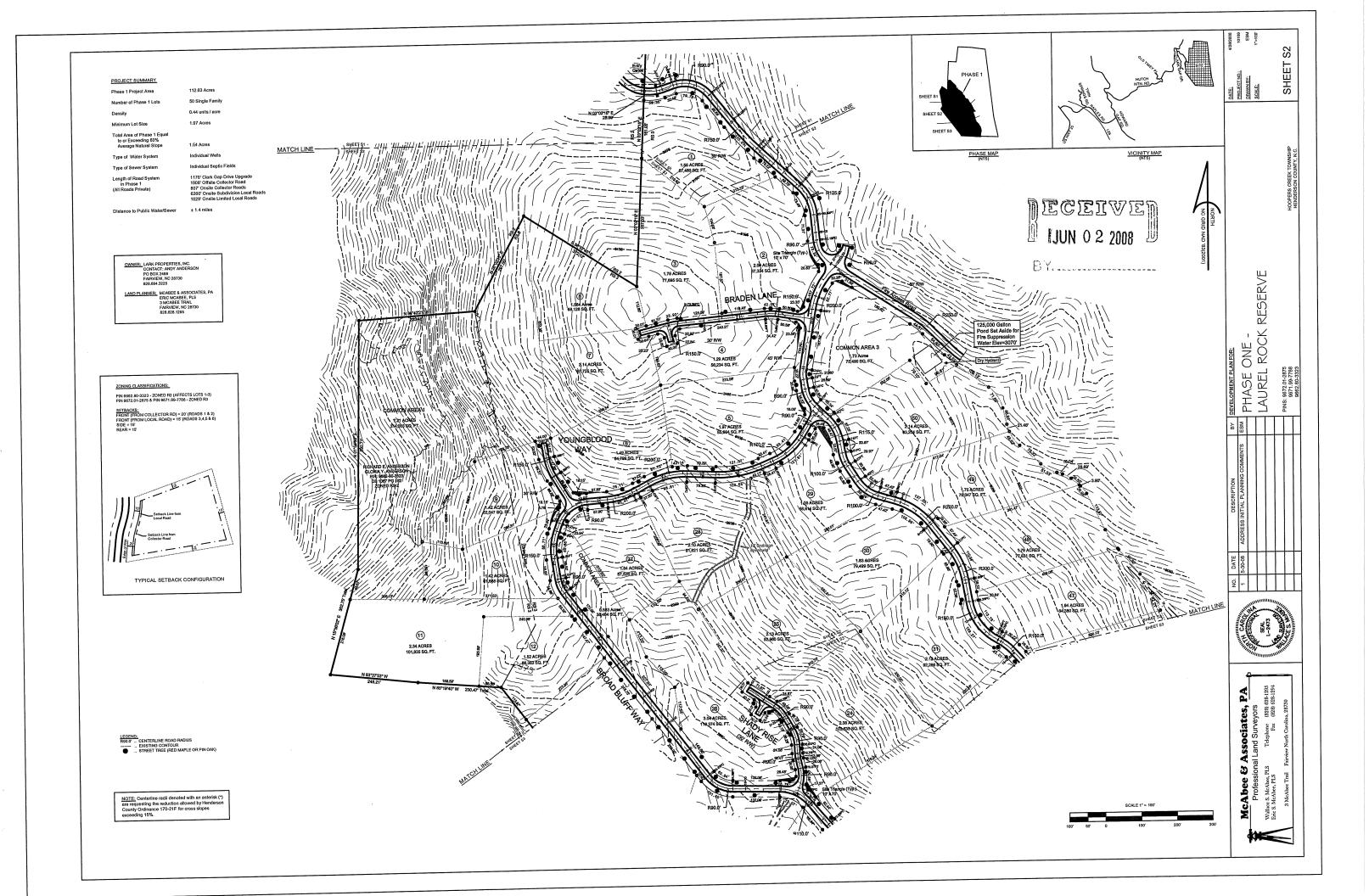
MCABEE & ASSOCIATES 3 MCABEE TRAIL FAIRVIEW, NC 28730 828-628-1295

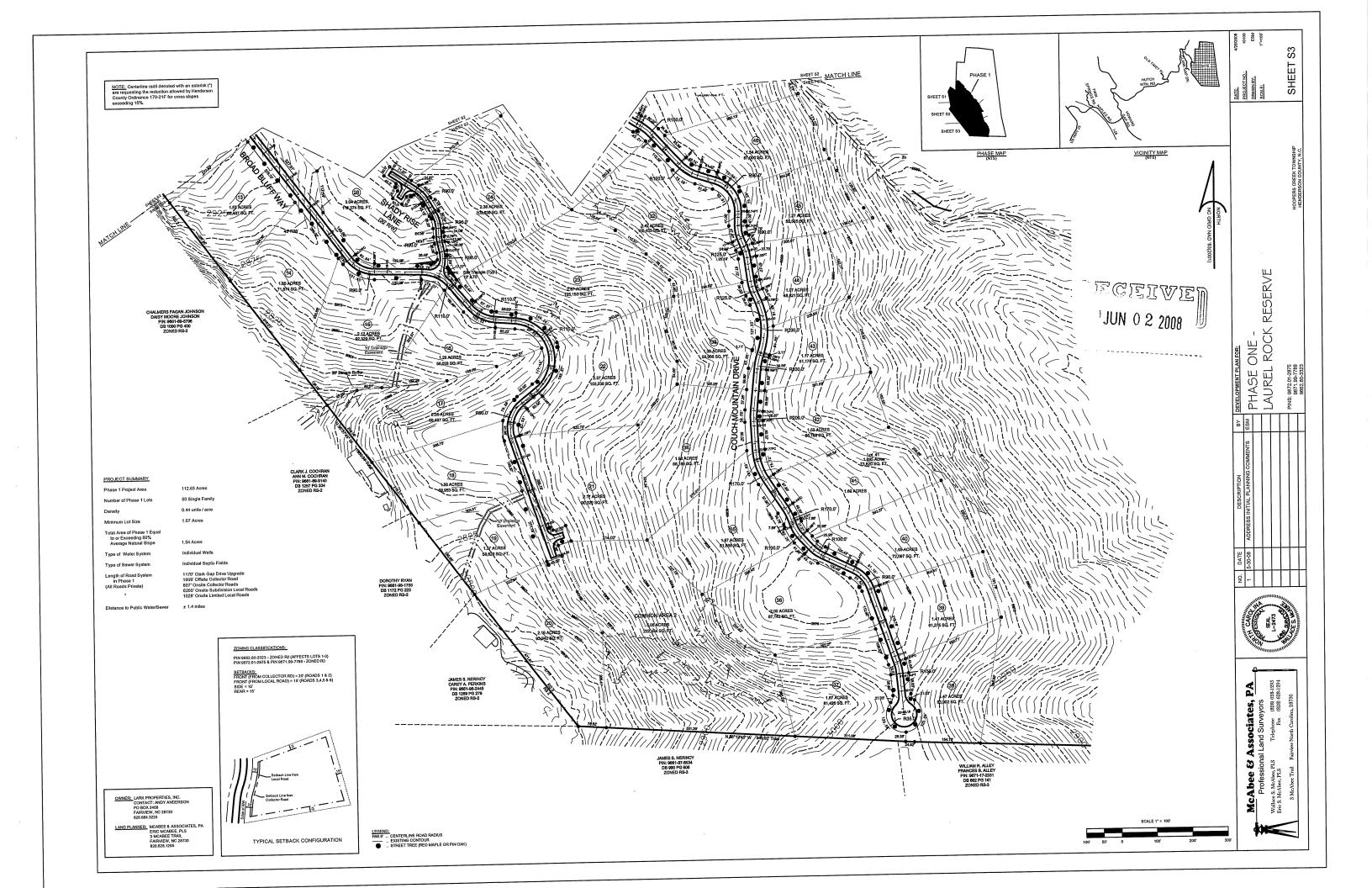
CONTACT: ERIC MCABEE, PLS

BEFORE YOU DIG

CALL 1-800-632-4949 N.C. ONE CALL CENTER IT'S THE LAWI





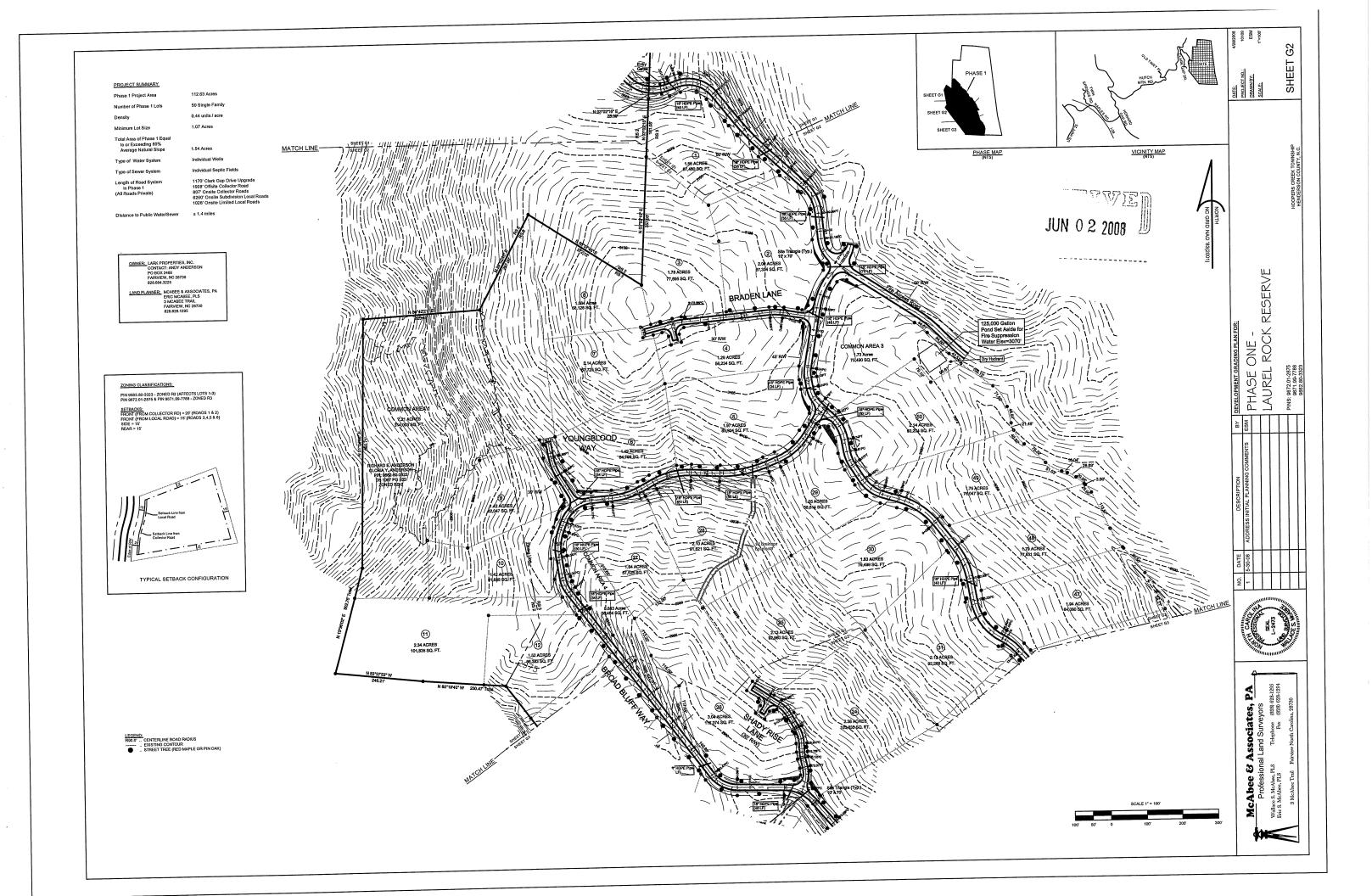


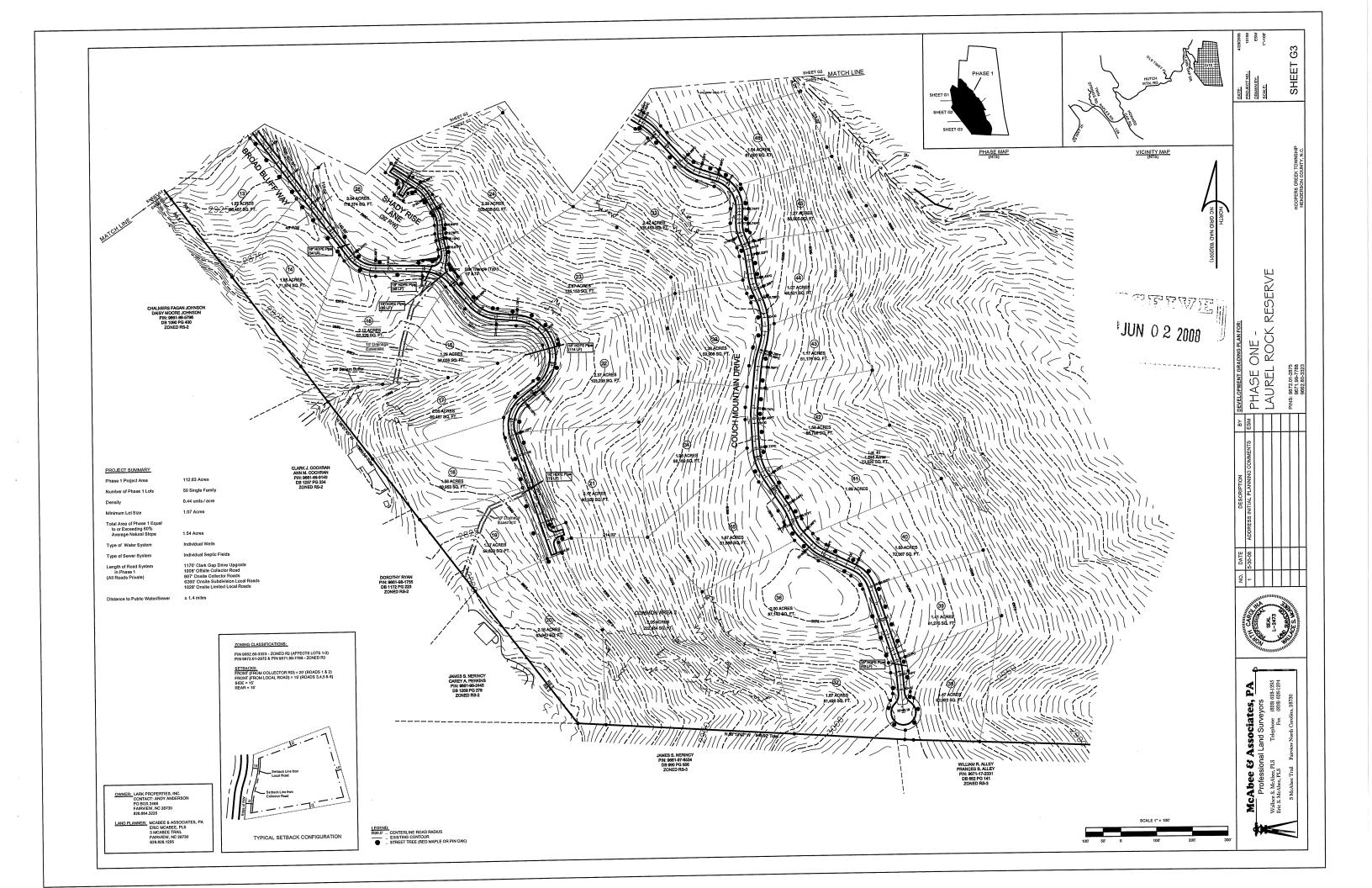
PROJECT SUMMARY VICINITY MAP PHASE MAP JUN 0 2 2008 ROBERT E. JONES SARA B. JONES PIN: 9662-72-2679 DB 1046 PG 107 TYPICAL SETBACK CONFIGURATION

SHEET G1

PHASE ONE -LAUREL ROCK RESERVE

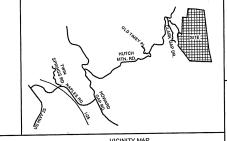
McAbee & Associates, PA
Professional Land Surveyors
Walters, McAbee, PLS
Fire S. McAbee, PLS
Fire S. McAbee, PLS





0.44 units / acre 1.54 Acres Not To Scale Private Local Residential Subdivision Road COUCH MOUNTAIN DRIVE **BROAD BLUFF WAY**





VICINITY MAP

............

DECEIVED JUN 02 2008

* Shoulder may be reduced to 2' where existing cross-slope exceeds 20%

Notes:

- Top 6" of compacted subgrade is to be compacted to minimum of 98% Standard Proctor and certified by Geotachnical Engineer.
- Aggregate base course to be compacted to minimum 100% Standard Proctor and certified by Geotechnical Engineer.
- Geotechnical Engineer to certify stone depth prior to installing bituminous concrete surface course.

 * Shoulder may be reduced to 4' where existing cross-slope is 10%-20% * Shoulder may be reduced to 2' where existing cross-slope exceeds 20%

Notes:

- Top 6" of compacted subgrade is to be compacted to minimum of 98% Standard Proctor and certified by Geotachnical Engineer.
- Aggregate base course to be compacted to minimum 100% Standard Proctor and certified by Geotechnical Engineer.
- Geotechnical Engineer to certify stone depth prior to installing bituminous concrete surface course.

PHASE ONE -LAUREL ROCK RESERVE

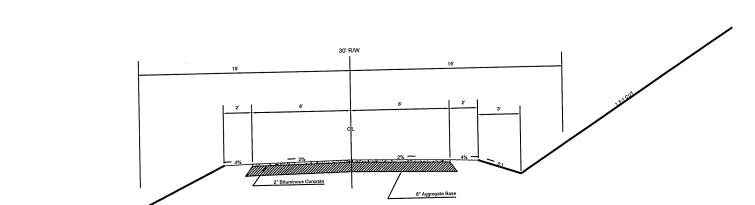
McAbee & Associates, PA
Professional Land Surveyors
Wallnes & McAbee, PLS
Eric S. McAbee, PLS
Frx (828) 628-1295

Not To Scale Private Residential Collector Road

> CLARK GAP UPGRADE LAUREL ROCK PARKWAY

Distance to Public Water/Sewer

0.44 units / acre



Not To Scale

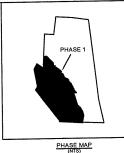
Private Limited Local Residential Subdivision Road

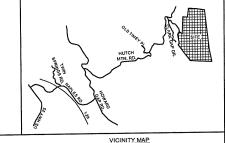
BRADEN LANE YOUNGBLOOD WAY SHADY RISE LANE


Notes:

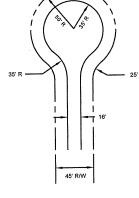
- Top 6" of compacted subgrade is to be compacted to minimum of 98% Standard Proctor and certified by Geotachnical Engineer.
- Aggregate base course to be compacted to minimum 100% Standard Proctor and certified by Geotechnical Engineer.
- Geotechnical Engineer to certify stone depth prior to installing bituminous concrete surface course.

PO BOX 2468 FAIRVIEW, NC 28730 828.684.3225

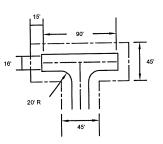




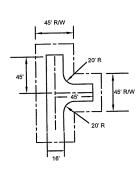




Symmetrical Cul-De-Sac Not To Scale



T-Turnaround Not To Scale



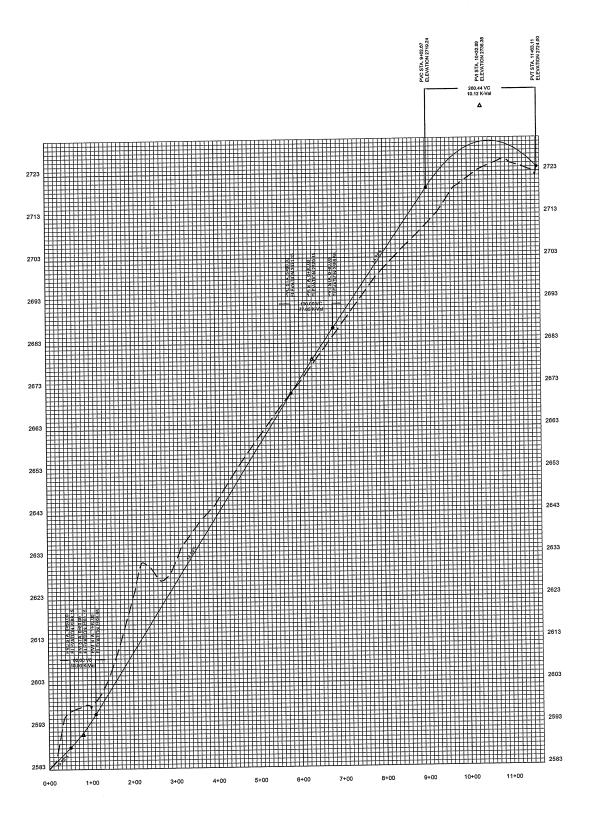
Branch Turnaround Not To Scale



SHEET RT2



McAbee & Associates, PA
Professional Land Surveyors
Walbee S. McAbee, PLS
Fix. S. McAbee, PLS
Fix. (828) 628-1295



CLARK GAP UPGRADE

HORIZONTAL SCALE: 1" = 100' VERTICAL SCALE: 1" = 10'



PHASE MAP

VICINITY MAP

RESERVE PHASE ONE -LAUREL ROCK F

IJUN 02 2008

BY



(828) 628-1295 (828) 628-1294

SHADY RISE LANE

HORIZONTAL SCALE: 1" = 100' VERTICAL SCALE: 1" = 10'

YOUNGBLOOD WAY

HORIZONTAL SCALE: 1" = 100' VERTICAL SCALE: 1" = 10'

50 Single Family 0.44 units / acre 1.07 Acres Total Area of Phase 1 Equal Individual Wells 1170' Clark Gap Drive Upgrade 1908' Offsite Collector Road 807' Onsite Collector Roads 6260' Onsite Subdivision Local Road 1028' Onsite Limited Local Roads 90.081 S 00.081 S C ELEVATION 3121.48 PVC STA, 4+67.93 ELEVATION 3114.22 ± 1.4 miles PVC STA. 11475.00 ELEVATION 3110.82 PVI STA. 1245.00 ELEVATION 3115.54 PVT STA. 12465.00 ELEVATION 3112.81 PVC STA. 3+19.49 ELEVATION 3110.78 PVI STA, 3+89.49 ELEVATION 3107.89 PVI STA, 15+95.52 ELEVATION 3099.71 COUCH MOUNTAIN DRIVE - SECTION 1

PROJECT SUMMARY

112.63 Acres



VICINITY MAP

JUN 0 2 2008

PHASE ONE -LAUREL ROCK RESERVE

SHEET RP2

McAbee & Associates, PA
Professional Land Surveyors
Wallace & McAbee, PLS
Eric S. McAbee, PLS
3 McAbee Trail Fairvier North Carolina, 28730

HORIZONTAL SCALE: 1" = 100' VERTICAL SCALE: 1" = 10'

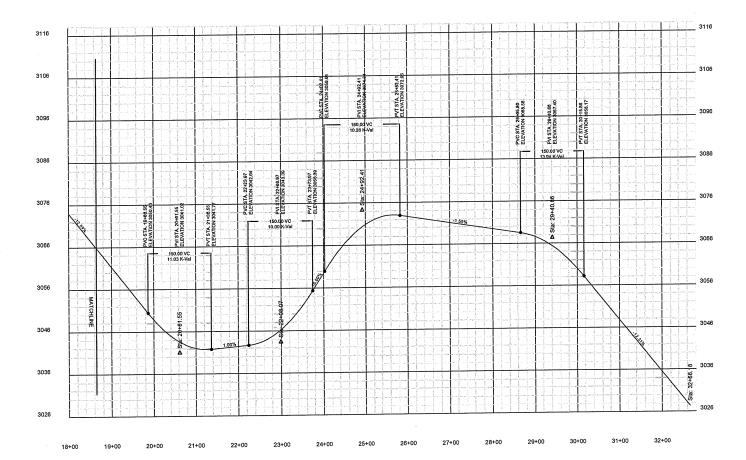
50 Single Family

Individual Wells Individual Septic Fields

0.44 units / acre

Length of Road System in Phase 1 (All Roads Private)

1170' Clark Gap Drive Upgrade 1908' Offsite Collector Road 807' Onsite Collector Roads 6260' Onsite Subdivision Local Roads 1028' Onsite Limited Local Roads

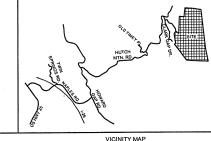


COUCH MOUNTAIN DRIVE - SECTION 2

HORIZONTAL SCALE: 1" = 100' VERTICAL SCALE: 1" = 10'

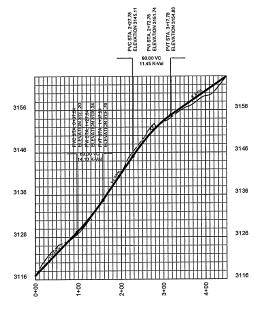


PHASE MAP



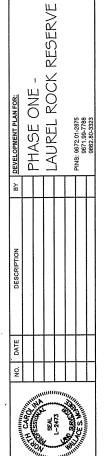
VICINITY MAP

JUN 02 2008



BRADEN LANE

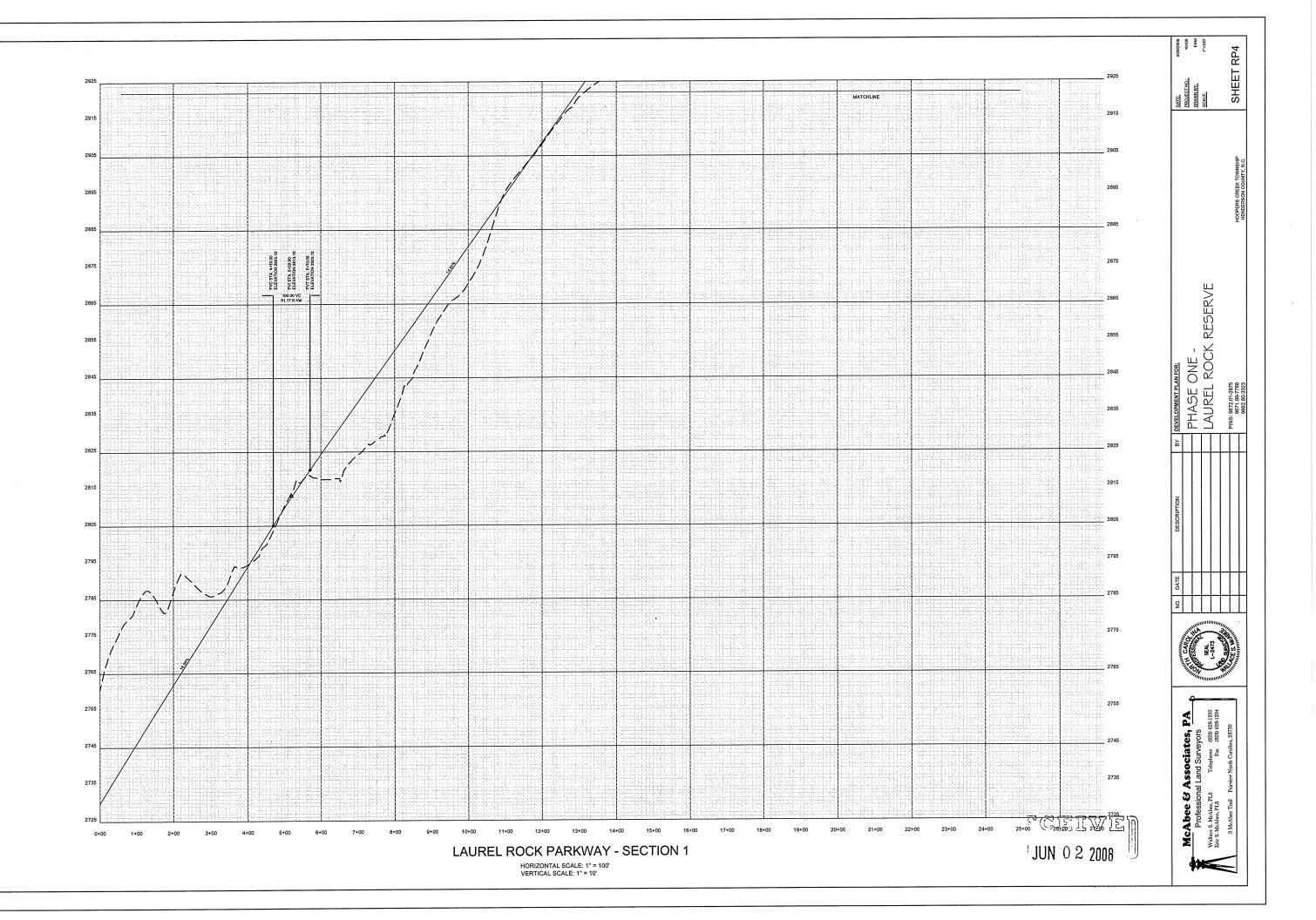
HORIZONTAL SCALE: 1" = 100' VERTICAL SCALE: 1" = 10'

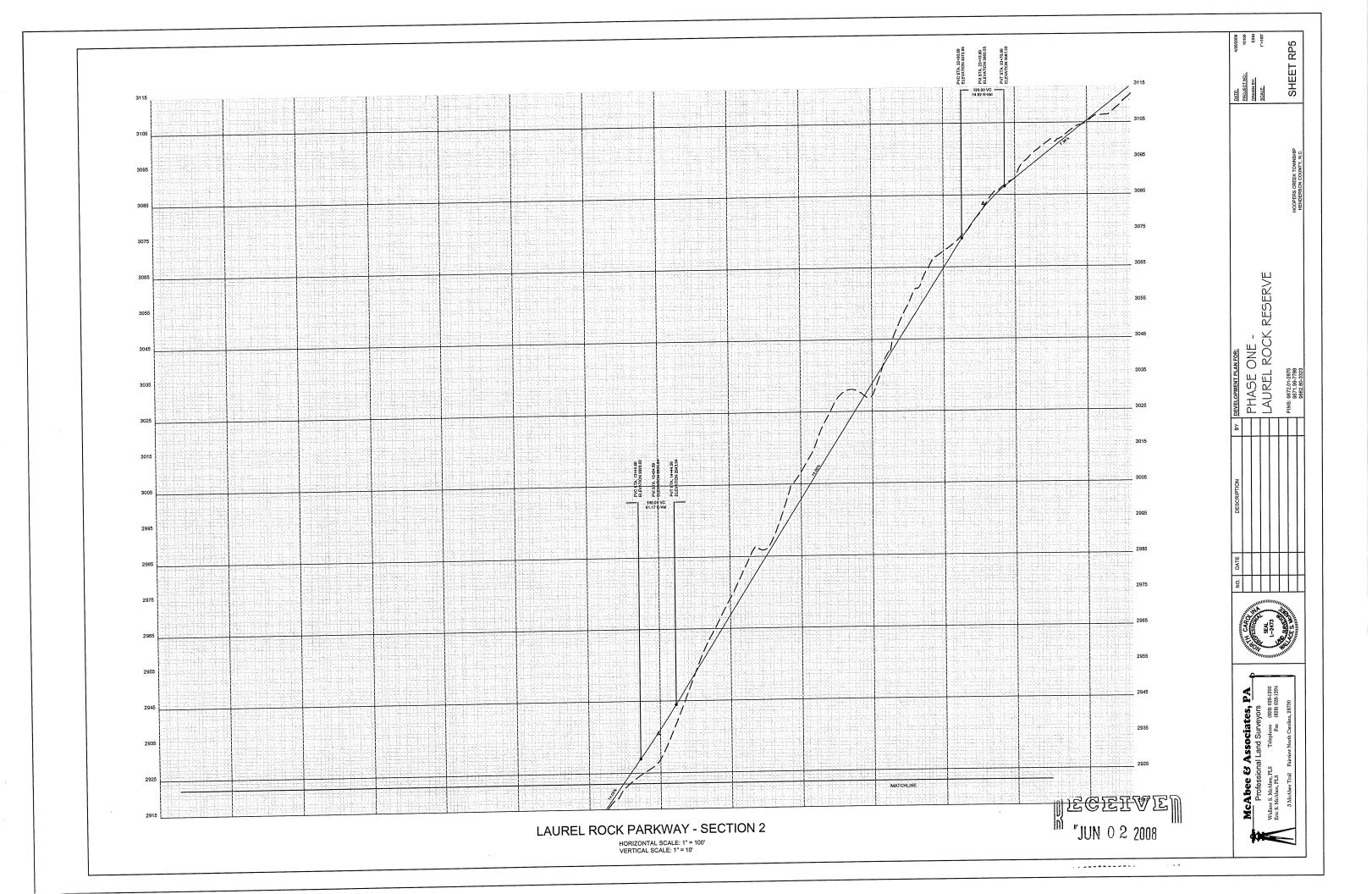


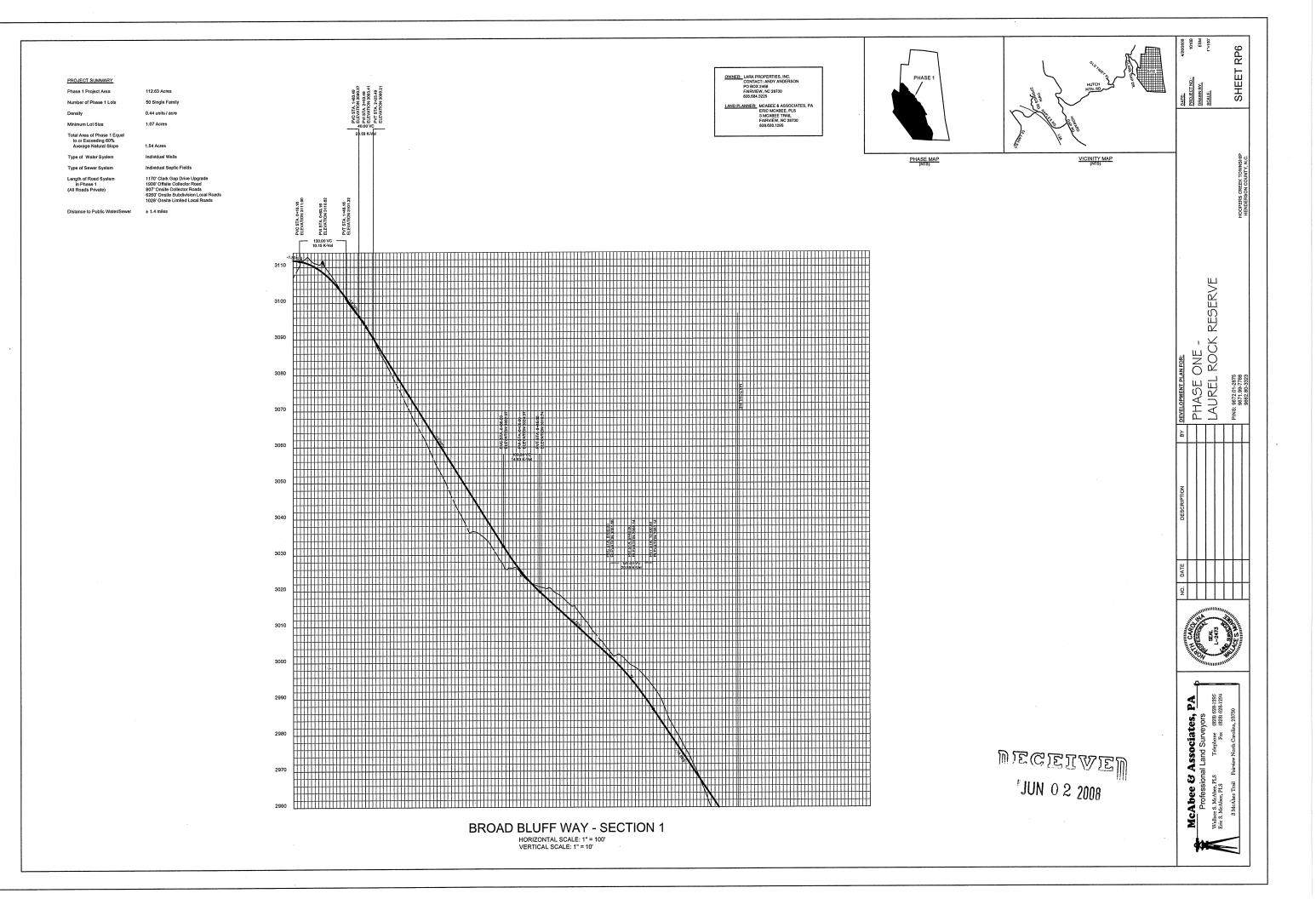
McAbee & Associates, PA
Professional Land Surveyors
Wallace S. McMac, PLS
Fric S. McMac

Wallace S. McAbee, PLS Eric S. McAbee, PLS

SHEET RP3









PHASE MAP

VICINITY MAP

RESERVE PHASE ONE -LAUREL ROCK F

JUN 0 2 2008

McAbee & Associates, PA
Professional Land Surveyors
Wallnes & McAbee, PLS
Enc & McAbee, PLS
Fax (828) 628-1295

BROAD BLUFF WAY - SECTION 2

HORIZONTAL SCALE: 1" = 100' VERTICAL SCALE: 1" = 10'