# REQUEST FOR BOARD ACTION HENDERSON COUNTY BOARD OF COMMISSIONERS

MEETING DATE: July 20, 2022

SUBJECT: Grant of easements to AT&T

PRESENTER: Charles Russell Burrell

ATTACHMENT(S): Proposed Easement Options

#### **SUMMARY OF REQUEST:**

Bellsouth Telecommunications, LLC d/b/a AT&T North Carolina seeks options for acquire easements from the County for fiber overlays to serve downtown Hendersonville.

County staff will be present and prepared if requested to give further information on this matter.

#### **BOARD ACTION REQUESTED:**

Approval of the options to acquire easements.

If the Board is so inclined, the following motion is suggested:

I move that the Board approve the proposed easements to AT&T, subject to modification of the proposed AT&T forms to require that the easements for lines (as opposed to switching facilities) be non-exclusive.

and no/100 dollars (\$ 5,000.00 ) when and if this option is exercised. The sum

herein agreed upon is in full payment for all rights herein granted. Should the Grantee choose to exercise this Option, then Grantor agrees to execute an easement (or servitude) conveyance document in form attached hereto as Exhibit "A",

herein granted. Grantee agrees to pay the owner Five Thousand

Easement (or Servitude).

LLC, d/b/a AT&T North Carolin attorneys, employees, officers,	<u>ıa</u> , ar	d its parent and its and its	parent's	direct and indi	rect affilia	
In witness whereof, the undersigned has/have caused this instrument to be executed on the day of <u>June</u> , <u>2022</u>						
Signed, sealed and delivered in	n the	presence of:				
Witness				(Address)	Name of	f Corporation
(Print Name) <u>N/A</u>						Square 8792
Witness			Ву:			
(Print Name) N/A			Title:_			
			Attest:			
State of, County (Parish) of						
Notary Public (Print Name)  TO BE COMPLETED BY GRA		_				
District	FRC		Wire Cente			Authority
North Carolina	8450				n/	
Drawing N/A	Area N		Plat Numbe	er		NC-2022-JUN-
Parcel ID 1013416		Approval Lee Sadler			Title Mgr-OS	SP Planning & Design SE/CA

and no/100 dollars (\$ 5,000.00 ) when and if this option is exercised. The sum

herein agreed upon is in full payment for all rights herein granted. Should the Grantee choose to exercise this Option, then Grantor agrees to execute an easement (or servitude) conveyance document in form attached hereto as Exhibit "A",

herein granted. Grantee agrees to pay the owner Five Thousand

Easement (or Servitude).

LLC, d/b/a AT&T North Carolin attorneys, employees, officers,	<u>ıa</u> , ar	d its parent and its and its	parent's	direct and indi	rect affilia	
In witness whereof, the undersigned has/have caused this instrument to be executed on the day of <u>June</u> , <u>2022</u>						
Signed, sealed and delivered in	n the	presence of:				
Witness				(Address)	Name of	f Corporation
(Print Name) <u>N/A</u>						Square 8792
Witness			Ву:			
(Print Name) N/A			Title:_			
			Attest:			
State of, County (Parish) of						
Notary Public (Print Name)  TO BE COMPLETED BY GRA		_				
District	FRC		Wire Cente			Authority
North Carolina	8450				n/	
Drawing N/A	Area N		Plat Numbe	er		NC-2022-JUN-
Parcel ID 1013416		Approval Lee Sadler			Title Mgr-OS	SP Planning & Design SE/CA

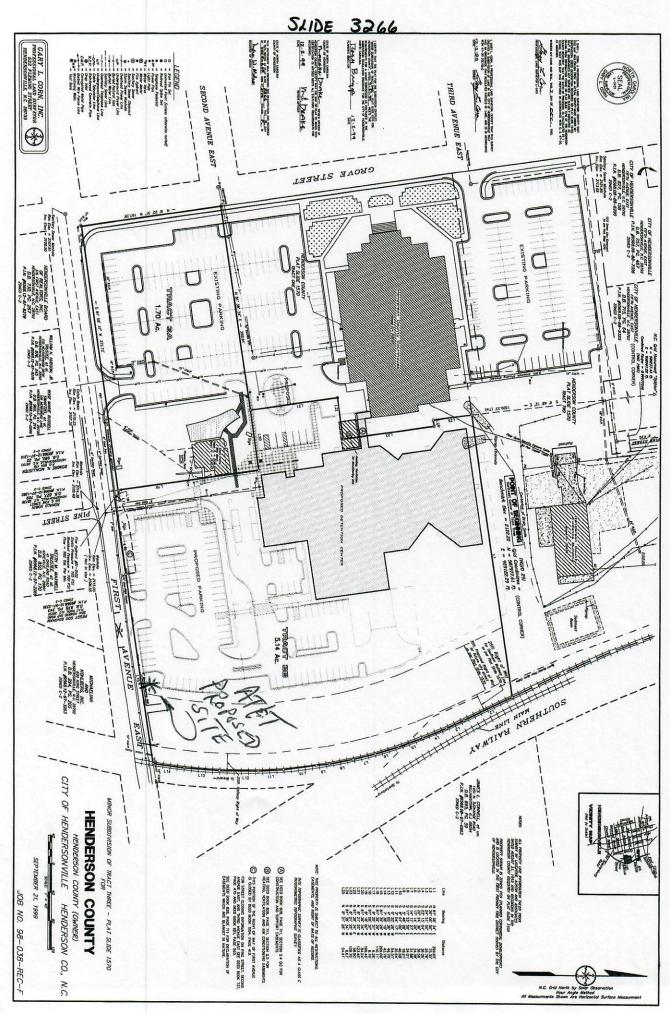
and no/100 dollars (\$ 5,000.00 ) when and if this option is exercised. The sum


herein agreed upon is in full payment for all rights herein granted. Should the Grantee choose to exercise this Option, then Grantor agrees to execute an easement (or servitude) conveyance document in form attached hereto as Exhibit "A",

herein granted. Grantee agrees to pay the owner Five Thousand

Easement (or Servitude).

LLC, d/b/a AT&T North Carolin attorneys, employees, officers,	<u>ia</u> , an	d its parent and its and its	parent's	direct and indir	éct affilia	
In witness whereof, the undersigned has/have caused this instrument to be executed on the day of						
Signed, sealed and delivered in	n the p	presence of:				
Witness						y Corporation
(Print Name) N/A						Square 8792
						0792
Witness			Ву:			
(Print Name) N/A			Title:_			
			Attest:			
State of, County (Parish) of, do hereby certify that ,, personally came before me this day and acknowledged that he(or she) is, (officer) of the ,, a corporation, and backed by authority duly given and as the act of the corporation, the foregoing instrument was signed in its name by its (officer) sealed with its corporate seal, and attested by himself (or herself) as its N/A (officer).						
Notary Public (Print Name)  TO BE COMPLETED BY GRANTEE						
District North Carolina	FRC 845C		Wire Center/NXX Hendersonville Church/		۸/	Authority
Drawing		a Number Plat Number			••	RWID
N/A	2241		N/A			NC-2022-JUN-
Parcel ID 1013416		Approval Lee Sadler			Title Mgr-OS	SP Planning & Design SE/CA





#### WARNING: THIS IS NOT A SURVEY

#### Parcel Information

REID:	1013416	Pin:	9568971859
Listed to:	HENDERSON COUNTY	Neighborhood:	GROVE STREET
Mailing Address:	1 HISTORIC COURTHOUSE SQUARE	Township:	Hendersonville
Mailing City, State, Zip:	HENDERSONVILLE, NC 28792	Municipality:	HENDERSONVILLE
Physical Address:	200 N GROVE ST	Tax District:	HENDERSONVILLE CITY
Deed:	000SLD/03266	Plat:	SLD 8133
Date Recorded:	1999-12-02 00:02:00.0	Elementary School District:	BRUCE DRYSDALE
Revenue Stamps:	0	Middle School District:	HENDERSONVILLE MIDDL
County Zoning:	Cities	High School District:	HENDERSONVILLE HIGH

Revenue Stamps:	0	Middle School District:	HENDERSONVILLE MIDDLE
County Zoning:	Cities	High School District:	HENDERSONVILLE HIGH
Property Description:	NEW COURTHOUSE	Soil:	Hayesville loam, 7 to 15 percent slopes
Map Sheet:	9568.08	Voting Precinct:	Hendersonville 2
Assessed Acreage:	13.96000000	<b>Commissioner District</b>	2

**Building Value:** \$23,806,600.00 **Agricultural District** None Found Land Value: \$9,729,600.00 North Carolina House District 117

Value To Be Billed: \$33,536,200.00 **U.S. House District** 11

**North Carolina Senate District** 48 Zone X, Not Shaded (Areas Flood Zone: outside of the floodplain)



Henderson County Geographic Information Systems (GIS) 200 North Grove Street Hendersonville, NC 28792 P: (828) 698-5124 F: (828) 698-5122

#### THIS IS NOT A SURVEY.

All information or data provided, whether subscribed, purchased or otherwise distributed, whether in hard copy or digital media, shall be at the user's own risk. Henderson County makes no warranties or guarantees, including the warranties of merchantability or of fitness for a particular purpose. Map data is not appropriate for, and is not to be used as, a geodetic, legal, or engineering base system. The data is not intended as a substitute for surveyed locations such as can be determined by a registered Public Land Surveyor, and does not meet the minimum accuracy standards of a Land Information System/Geographic Information System Survey in North Carolina (21 NCAC 56.1608).

### EXHIBIT "B"

COUNTY! HENDERSON

OWNER: HENDERSON COUNTY

PARCEL ID! 1013416

LOCATION: 320 N. GROVE ST.

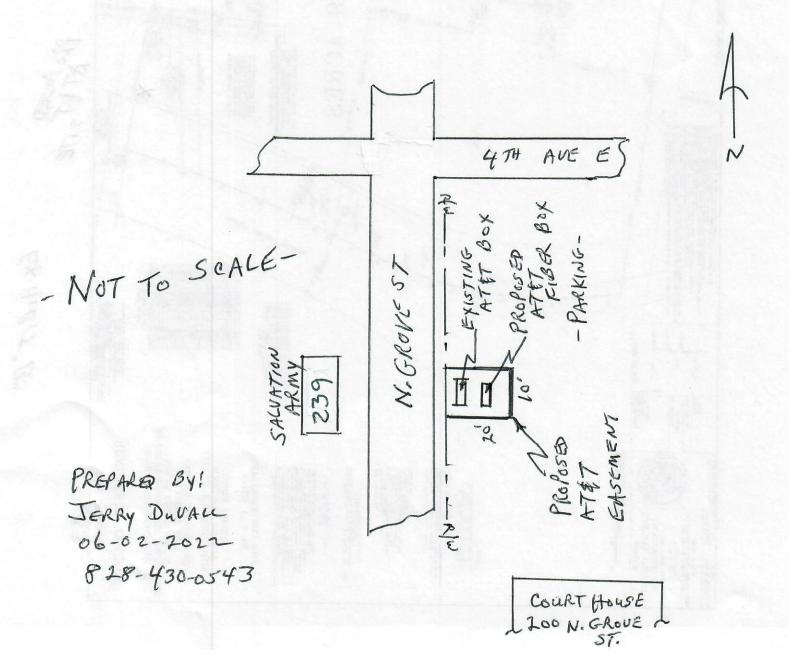
DEED BHPG: SLD 63266

PLAT: SLD 8133

CONTACT: JOHN MITCHELL @ 828-697-4809

JOB:

RWID: NC-2022- JUN-



## EXHIBIT "A"

STATE OF NORTH CAROLINA COUNTY OF	8416-C-NC (06-2019)
Preparer's name and address:  Jerry L. DuVall	Grantee's Address: BellSouth Telecommunications, LLC, d/b/a AT&T North Carolina
2641 Holly Hills Drive	100 S. Eugene Street
Valdese, NC 28690	Greensboro, NC 27401
	EASEMENT
TELECOMMUNICATIONS, LLC, d/b/a AT&T N agents, successors, assigns, and allied and asso to construct, operate, maintain, add, and/or remorand associated fuel supply systems as a means or related services as the Grantee may from tild described in Deed Book  County, North Carolina Records, and, to the fulles	nich is hereby acknowledged, the undersigned owner(s) of the erred to as Grantor, do(es) hereby grant to BELLSOUTH orth Carolina, a Georgia limited liability company, its licensees, iciated companies, hereinafter referred to as Grantee, an easement ove such systems of communications, facilities, standby generators of providing uninterrupted service during commercial power outages, me to time require upon, over, and under a portion of the lands page st extent the Grantor has the power to grant, upon, over, along, and for through said property. The said easement is more particularly provided the communications, facilities, standby generators of providing uninterrupted service during commercial power outages, me to time require upon, over, and under a portion of the lands page at extent the Grantor has the power to grant, upon, over, along, and or through said property. The said easement is more particularly provided the communications, facilities, standby generators of providing uninterrupted service during commercial power outages, me to time require upon, over, and under a portion of the lands page.
and under said easement for communications equip from said easement at all times; the right, but natives, undergrowth, or other obstructions; the right cut all dead, weak, leaning, or dangerous trees of upon the lines or systems of communication facilities, systems of communications, or related	dusive right to allow any other person, firm, or corporation to oment or lay cable or conduit or other appurtenances upon, over, relectric power transmission or distribution; ingress to and egress not the obligation, to clear the easement and keep it cleared of all nt, but not the obligation, to trim and cut and keep trimmed and or limbs outside the easement which might interfere with or fall or power transmission or distribution; the right to relocate said and services on said lands to conform to any future highway to test and maintain generators and associated equipment; and

To have and to hold the above granted easement unto BellSouth Telecommunications, LLC, d/b/a AT&T North Carolina, its licensees, agents, successors, assigns, and allied and associated companies forever and in perpetuity.

on the site.

the right to allow any other person, firm, or corporation to provide for fuel/energy distribution to equipment placed

Grantor warrants that Grantor is the true owner of record of the above described land on which the aforesaid easement is granted.

	LATIONS OR COMMENTS: ecial stipulations shall control	in the event of conflict with any	of the foregoing easement:  8416-C-NC (06-2019) Page 2
In witness where	of, the undersigned has/have	caused this instrument to be ex	recuted on the day of
Signed, sealed a	nd delivered in the presence of	of:	
			Name of Company/Corporation
Witness (Print Name)		(Address)	
Witness		 By:	
(Print Name)		Title:	
		Attest:	
State of North Ca	arolina, County of		
(officer) of the	before me this day and ackno	owleged that he(or she) is	, a company/ y/corporation, the foregoing instrument
was signed in its	name by its ate seal, and attested by hims		(officer), sealed with its
Witness my hand	d and seal, this day	of,	
Notary Public (Print Name)		My Commiss	sion Expires:
TO BE COMPLE	TED BY BELLSOUTH TELEC	COMMUNICATIONS, LLC.	
District	FRC	Wire Center/NXX	Authority
Drawing N/A	Area Number	Plat Number	RWID
Approval  Kevin W. Hogse	ed	Title Mgr-OSP Plan	ning & Design